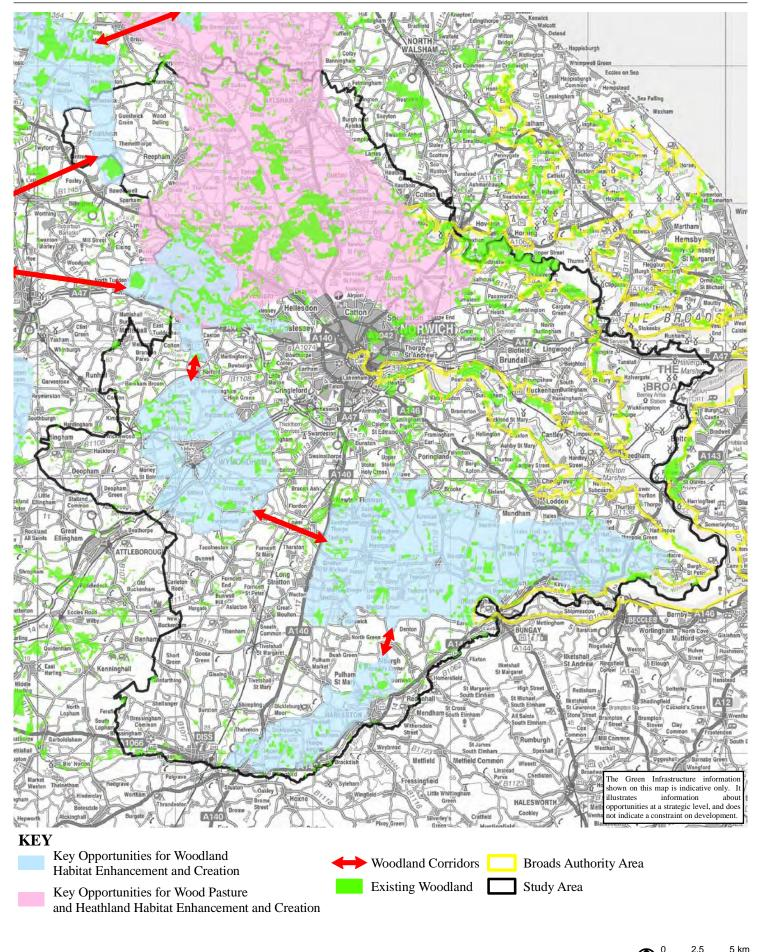


Conservation Sites

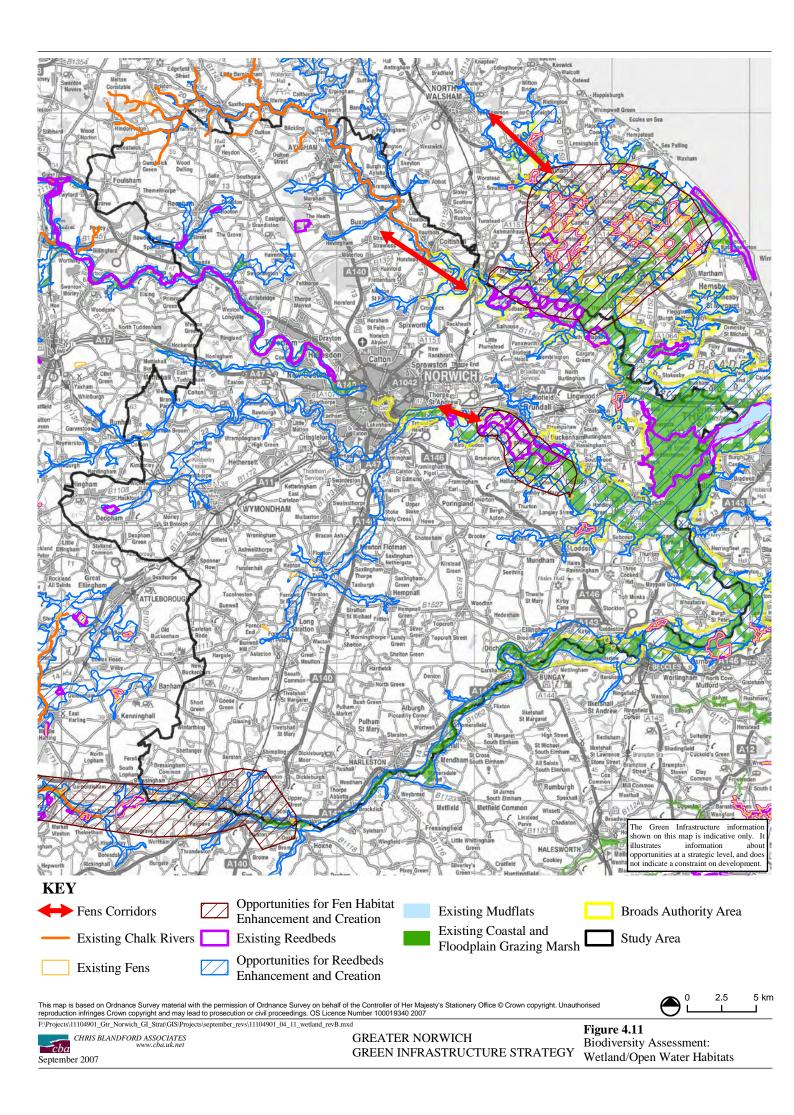


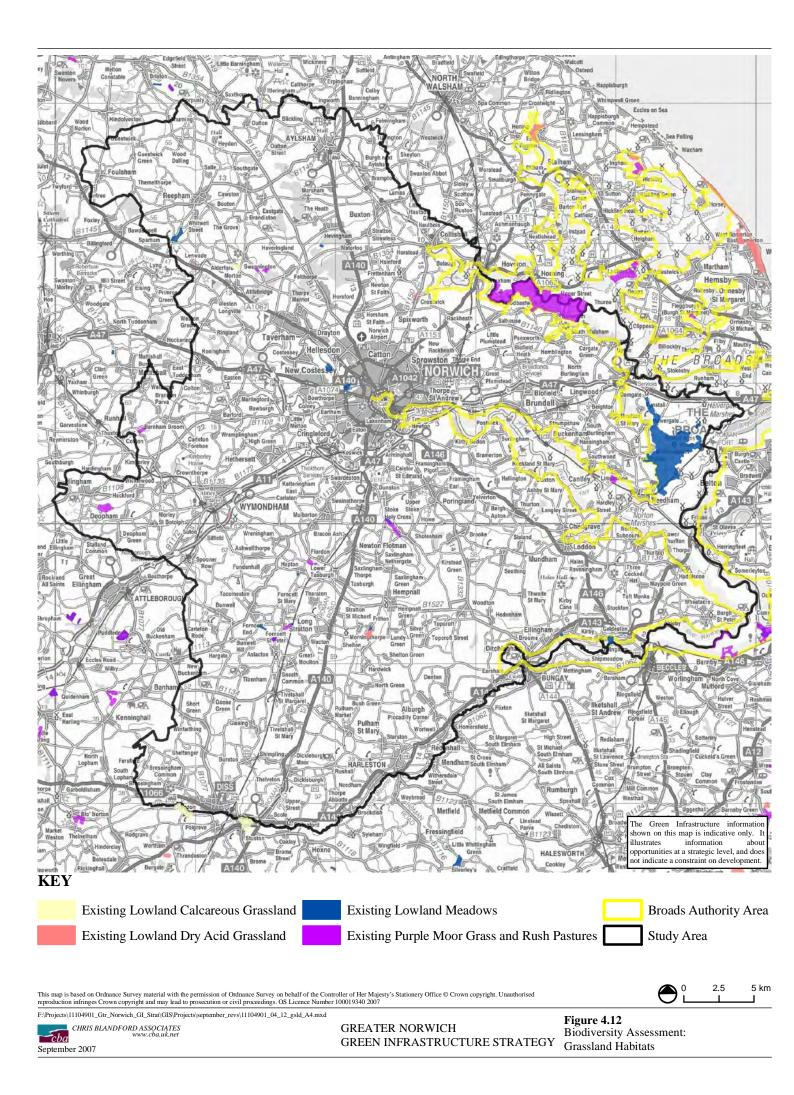
This map is based on Ordnance Survey material with the permission of Ordnance Survey on behalf of the Controller of Her Majesty's Stationery Office © Crown copyright. Unauthorised reproduction infringes Crown copyright and may lead to prosecution or civil proceedings. OS Licence Number 100019340 2007

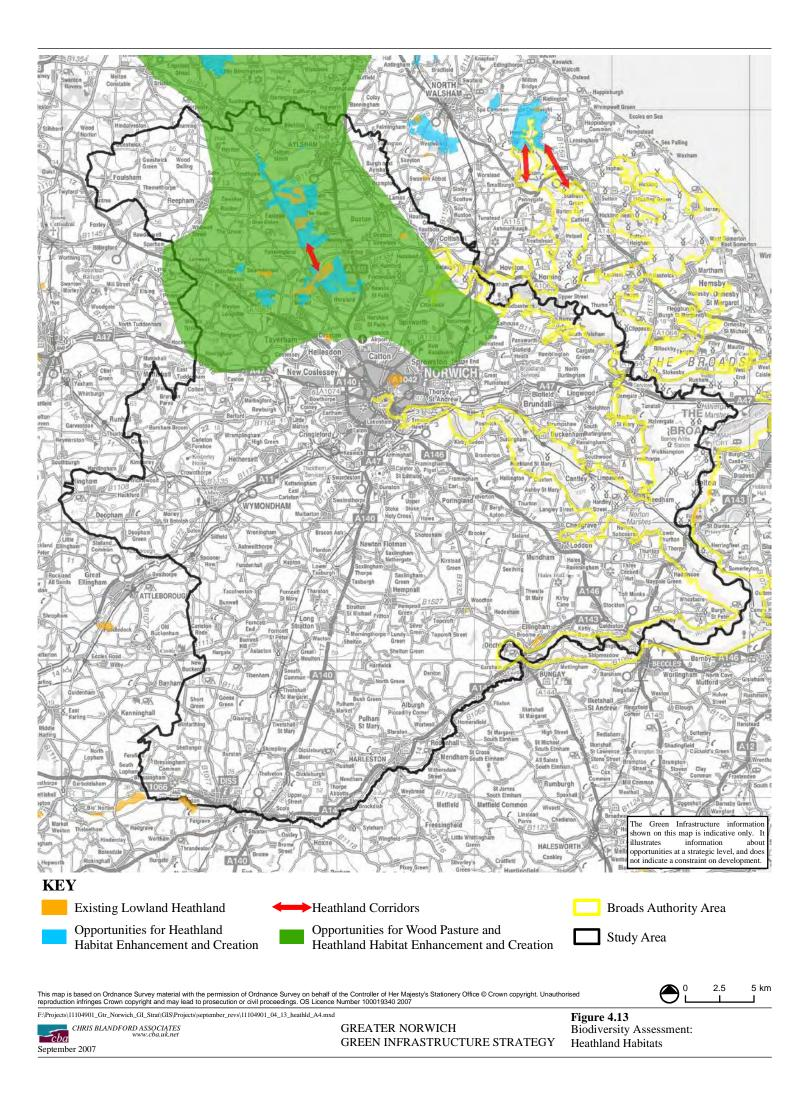
F:\Projects\\\11104901\_\Gtr\_\Norwich\_\GI\_\Strat\\GIS\\Projects\\september\_\revs\\\11104901\_\Od\_\Almxd

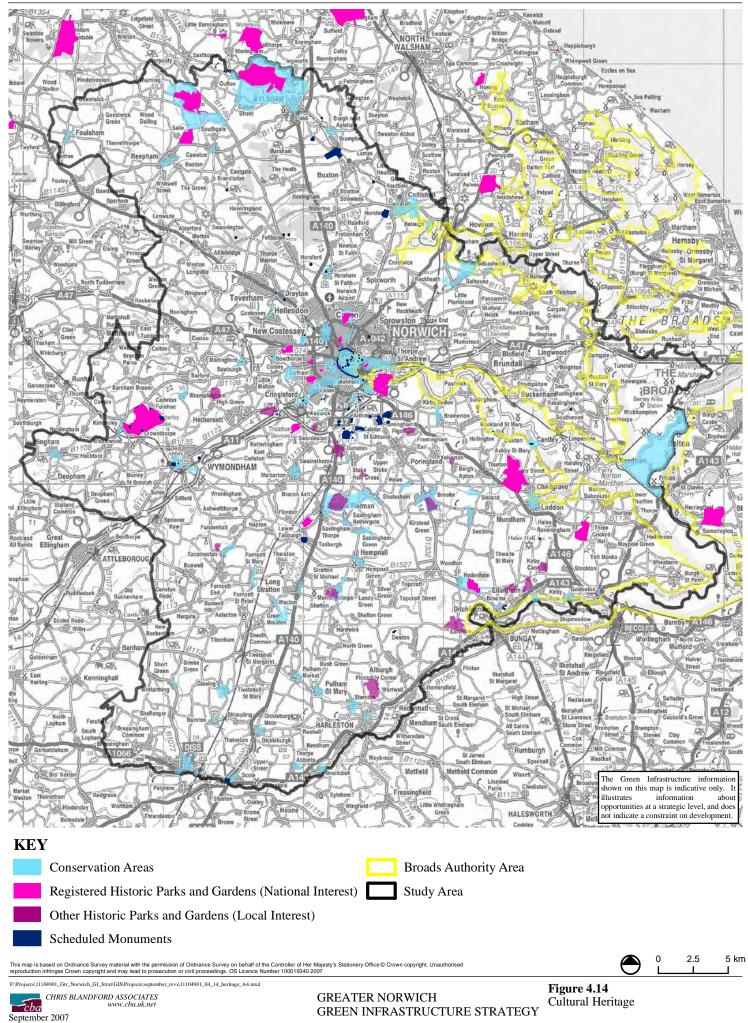
Figure 4.10
Biodiversity Assessment:

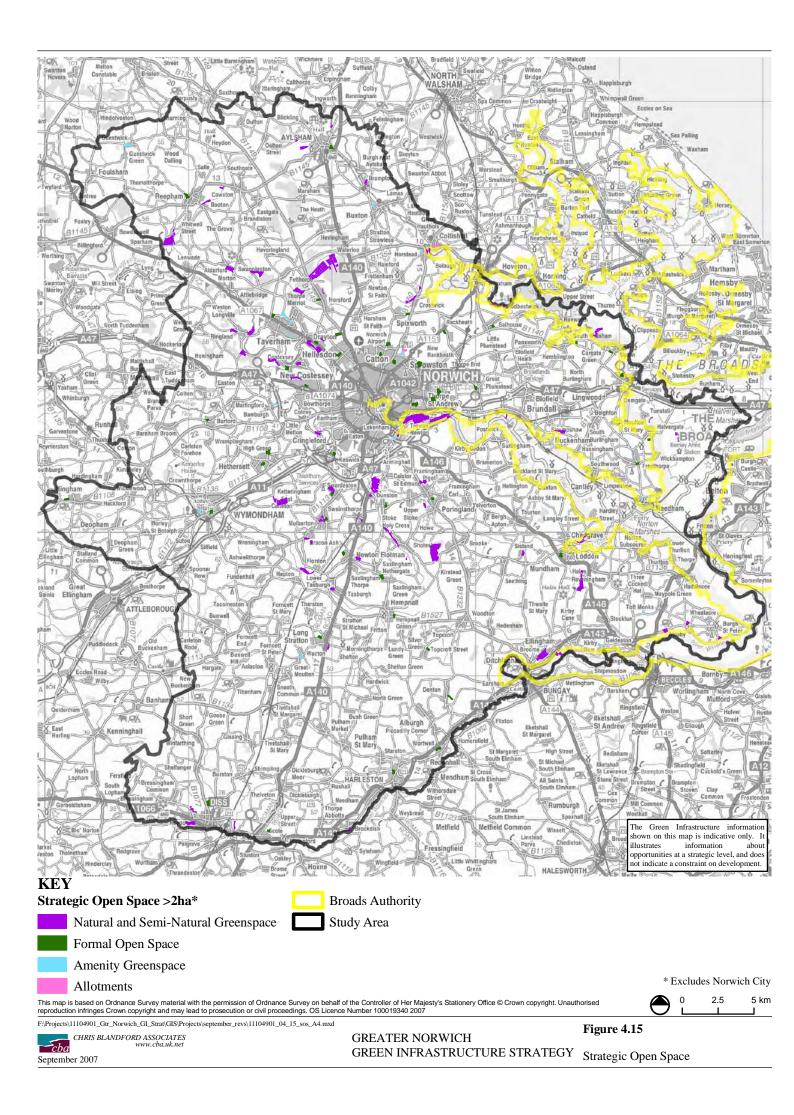
Woodland Habitats

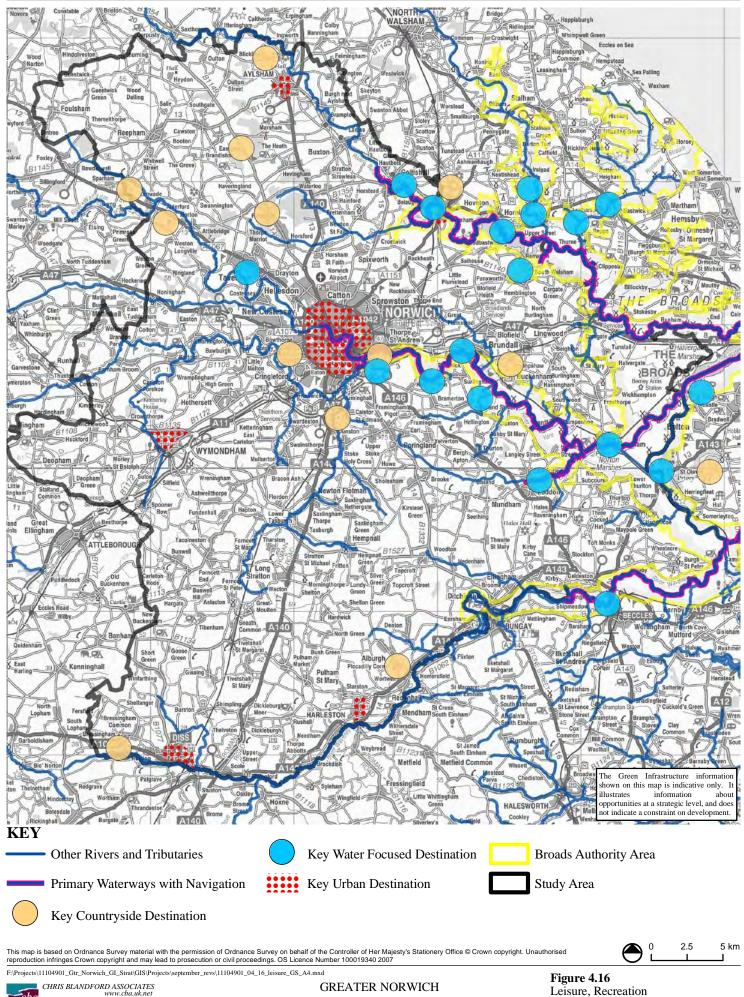








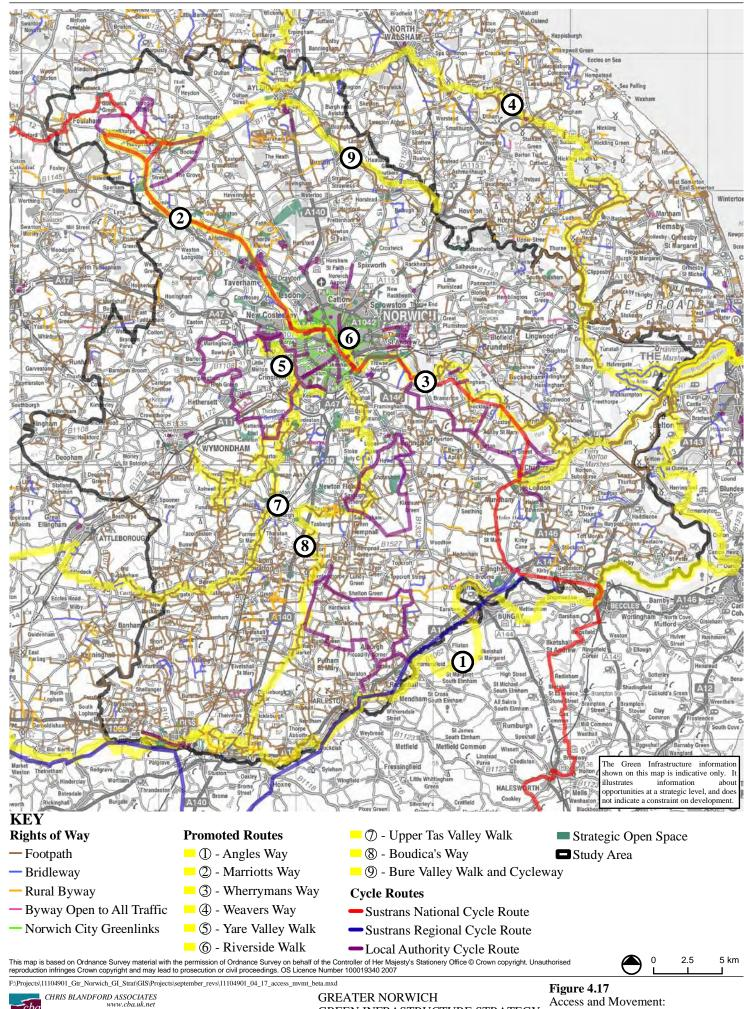




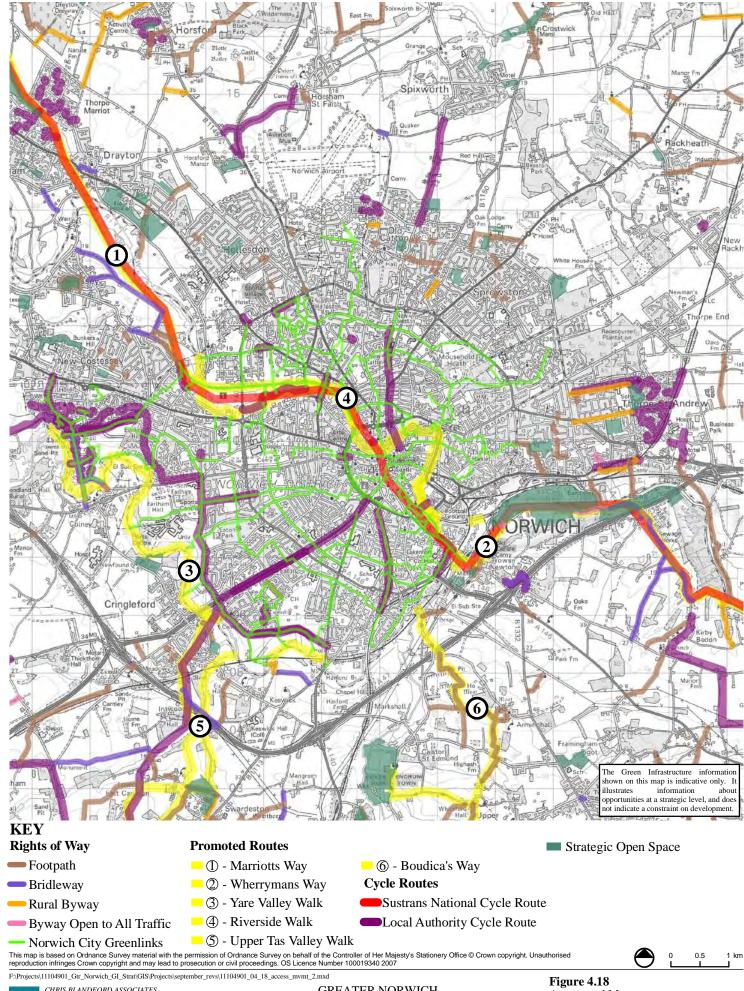
**GREATER NORWICH** 

GREEN INFRASTRUCTURE STRATEGY

Leisure, Recreation and Tourism Destinations



September 2007



CHRIS BLANDFORD ASSOCIATES
www.cba.uk.net

September 2007

GREATER NORWICH
GREEN INFRASTRUCTURE STRATEGY

Figure 4.18
Access and Movement:
Norwich Urban Area