Greater Norwich Development Partnership

Greater Norwich Development Partnership Board			
Date:	Thursday 19 September 2013		
Time:	2pm (Please note that refreshments will be available outside the council chamber from 1.30pm)		
Venue:	Council Chamber, City Hall, Norwich City Council, St Peters' Street, Norwich		
Board members:	Officers:		
Norwich City Council Cllr Brenda Arthur Cllr Mike Stonard Cllr Alan Waters		Mike Burrell Jerry Massey Graham Nelson	
Broadland District Cou Cllr Stuart Clancy Cllr Andrew Proctor Cllr Shaun Vincent	Incil	Paul Harris Phil Kirby	
South Norfolk Council Cllr Derek Blake Cllr Colin Foulger Cllr John Fuller		Tim Horspole Adam Nicholls	
Norfolk County Counc Cllr Deborah Gihawi Cllr Judy Leggett Cllr George Nobbs Cllr Brian Watkins	il	Sandra Eastaugh Richard Doleman Mike Jackson Phil Morris	
Broads Authority Cllr Murray Gray		Andrea Long	
Homes & Communities Agency Claire Hupton			
New Anglia Local Ente Andy Wood	y Wood Chris Starkie		



Norfolk County Council
Proads Authority
The Broads - a member of the
National Park family

City Council South Norfolk

Broadland

5

9

AGENDA

1. Apologies

To receive apologies for absence.

2. Declarations of interest

(Please note that it is the responsibility of individual members to declare an interest prior to the item if they arrive late for the meeting).

3. Minutes

To approve the minutes of the meeting held on 13 December 2012.

4. Joint core strategy update

Purpose: This report provides an update for information on progress on the Joint Core Strategy since the last board meeting in December 2012.

5. City Deals - Verbal update

Purpose: To receive a verbal update on progress

6. Norwich Area Transportation Strategy Implementation Plan 17

Purpose: To inform GNDP of the updated Norwich Area Transportation Strategy Implementation Plan, which the County Council's Cabinet will be asked to adopt in October.

7. Proposal for dissolving the Greater Norwich Development Partnership 67

Purpose: This report proposes dissolving the Greater Norwich Development partnership and recommends a course of action to establish a Greater Norwich Growth Board

8. Greater Norwich EU funding bid

Purpose: To inform members of the Greater Norwich EU funding bid.

FOR FURTHER INFORMATION PLEASE CONTACT -

Committee officer: Andy Futter Tel. No: 01603 212029 E-mail: andyfutter@norwich.gov.uk

Norwich City Council Democratic services City Hall Norwich NR2 1NH

11 September 2013





If you would like this agenda in large print, audio, Braille, alternative format or in a different language, please call Andy Futter, senior committee officer on 01603 212029 or email andyfutter@norwich.gov.uk



Ramps and automatic entrance doors are provided for wheelchairs and mobility scooters at the Bethel Street entrance for access to the main reception and lifts to other floors.

There are two lifts available in City Hall giving access to the first floor committee rooms and the council chamber where public meetings are held. The lifts accommodate standard sized wheelchairs and smaller mobility scooters, but some electric wheelchairs and mobility scooters may be too large. There is a wheelchair available if required.



A hearing loop system is available.

Please call Andy Futter, senior committee officer on 01603 212029 or email <u>andyfutter@norwich.gov.uk</u> in advance of the meeting if you have any queries regarding access requirements.

Greater Norwich Development Partnership Board

2pm to 2.40pm

13 December 2012

Present:	Councillor Brenda Arthur (Norwich City Council) (chair) Councillor Andrew Proctor (Broadland District Council) Councillor Derek Blake (South Norfolk Council) Councillor John Fuller (South Norfolk Council) Councillor Graham Plant (Norfolk County Council)
In attendance:	Phil Kirby (Broadland District Council) Paul Harris (Broadland District Council) Mike Burrell (Norwich City Council) Jerry Massey (Norwich City Council) Graham Nelson (Norwich City Council) Tim Horspole (South Norfolk Council) Andy Radford (South Norfolk Council) Mike Jackson (Norfolk County Council) Richard Doleman (Norfolk County Council) Phil Morris (Norfolk County Council) Chris Starkie (New Anglia Local Enterprise Partnership) Sandra Eastaugh (Greater Norwich Development Partnership) Amy Baxter (Greater Norwich Development Partnership)
Apologies:	Councillor Stuart Clancy (Broadland District Council) Councillor Shaun Vincent (Broadland District Council) Councillor Bert Bremner (Norwich City Council) Councillor Alan Waters (Norwich City Council) Councillor Colin Foulger (South Norfolk Council) Councillor Derrick Murphy (Norfolk County Council) Councillor Ann Steward (Norfolk County Council) Councillor Murray Gray (Broads Authority) Andrea Long (Broads Authority) Claire Hupton (Homes and Communities Agency) (and also Nick Lockley, substitute for Claire Hupton) Andy Wood (New Anglia Local Enterprise Partnership)



1. DECLARATIONS OF INTEREST

There were no declarations of interest.

2. HANDOVER OF CHAIR

RESOLVED to:

- (1) confirm the handover of the chair of the Greater Norwich Development Partnership Board from Councillor Andrew Proctor, Broadland District Council, to Councillor Brenda Arthur, Norwich City Council;
- (2) record the board's gratitude to Councillor Andrew Proctor and Broadland District Council for chairing and hosting meetings over the last year.

3. MINUTES

RESOLVED to approve the minutes of the meeting held on 20 September 2012.

4. JOINT CORE STRATEGY (JCS) – PROPOSED SUBMISSION OF THE REMITTED PARTS FOLLOWING THE LEGAL CHALLENGE OF THE JOINT CORE STRATEGY

Phil Kirby introduced the report and said that the conclusion from all the existing evidence, and taking into account recent evidence and representations, was that the remitted parts remain sound. Richard Doleman then presented the report. He confirmed that there was no evidence to alter the board's previous conclusions. There were some typographical errors and cross references in the text and the respective authorities were recommended to delegate the final approval to officers. He outlined the timetable for the approval and submission of the remitted parts on 4 February 2013 and that adoption was anticipated by mid August 2013.

Councillor Arthur thanked the officers for their continuing hard work and recognised the huge amount of work which was seconded by Councillor Proctor. Councillor Proctor added that compliance with the judgment and order had been the key driver throughout the process and the councils had sought legal advice and could be confident that it was compliant with the judgment and order. The housing topic paper addressed the revocation of the East of England Regional Spatial Strategy (RSS) and gave assurance that the JCS would not be affected. He therefore proposed the recommendations in the report.

During discussion a member referred to the revocation of the RSS in 2010 and pointed out that the Planning Inspectorate had been satisfied that the JCS was

NORWICH

Broadland



Norfolk County Council Broads Authority NEWANGLIA

City Council South Norfolk

based on local evidence and not reliant on the RSS. Another member pointed out that it would be remiss not to prepare for a 15% growth in housing in the Greater Norwich Area.

RESOLVED to approve the recommendations in the report as follows:

"Having taken account of the information in this report and representations received during the publication period, The Greater Norwich Development Partnership Board considers it appropriate for the local planning authorities to submit the remitted parts of the Joint Core Strategy to the Secretary of State unchanged from the originally submitted version.


The Greater Norwich Development Partnership Board recommends to the constituent authorities:

- (1) That the Proposed Submission Document is considered to be legally compliant and sound; and,
- (2) That the "Joint Core Strategy for Broadland, Norwich and South Norfolk: proposed submission document" and supporting documents should be submitted to the Secretary of State under Regulation 22 of the Town and Country Planning (Local Planning) (England) Regulations 2012."

5. WAVE 2 CITY DEALS

Jerry Massey referred to the board's discussion about the first wave of the City Deals process 9 months ago and said that Greater Norwich (Broadland, Norwich and South Norfolk District Councils, Norfolk County Council and New Anglia Local Economic Partnership) was one of twenty towns or cities that had been invited by the Treasury to submit an expression of interest in the second wave of City Deals. He outlined the process following submission of an expression of interest in November 2012 to the agreement of the final City Deals in November 2013. Successful authorities would be invited for further negotiation in January. A bespoke offer would be worked up which focused on Norwich Research Park and the life sciences. This would be the blueprint for other sectors. The government could be confident that two tier local authorities could work together in partnership as evident in the GNDP and the JCS. New Anglia Local Enterprise Partnership was very supportive of the bid. Greater Norwich was one of four City Deals in the region, as Ipswich, Cambridge and Southend had also been invited to submit an expression of interest in the second wave of the City Deals.

Broadland District Council and Norwich City Council would be seeking member approval for the final submission of an expression of interest to the Treasury in the first two weeks of January. Norfolk County Council and South Norfolk District Council had delegated authority to approve the submission to officers in consultation with the leader of the council.



Morfolk County Council Broads Authority NEWANGLIA





City Council South Norfolk

NORWICH

RESOLVED to note the report.

6. DATE OF NEXT MEETING.

RESOLVED to confirm:

- (1) the date of the next meeting will be held on 21 March 2013 in the council chamber at City Hall, St Peter's Street Norwich; and,
- (2) the board will meet at 2pm on the following dates:
 - 20 June 2013;
 - 19 September 2013;
 - 12 December 2013.

CHAIR





Joint Core Strategy update Phil Kirby, Chief Executive, Broadland District Council

Summary

This report provides an update for information on progress on the Joint Core Strategy since the last board meeting in December 2012.

Recommendation

(i) That members note the update report and agree that representations be submitted on MM2 and MM8 before 21st October.

1. Introduction

- 1.1 Since the GNDP Board last met on 13th Dec 2012 considerable progress has been made in relation to the Joint Core Strategy. In accordance with the recommendation agreed at the December Board meeting the three local planning authorities each resolved to submit the part JCS to the Secretary of State for Examination.
- 1.2 Submission took place on 4th Feb and Planning Inspector David Vickery was appointed to undertake the Examination. Matters and Questions for the Examination were published on 1st March and a pre-hearing meeting held on 16th April.
- 1.3 The Examination itself commenced on 21st May and ran until 23rd May. Although many of the matters debated were resolved adequately it became clear during the examination that the Inspector viewed some of the evidence in front of him as insufficient to enable him to reach a judgement that the plan was sound in all respects. In particular he wanted further information in relation to housing land supply and the viability of growth proposals. It also became apparent during the debates that the Inspector considered that some modifications to the plan would be necessary for it to be found sound.
- 1.4 In the light of the above the Councils requested an adjournment to the Examination on 23rd May to allow further evidence to be prepared. The Inspector agreed to the adjournment, gave a deadline of 21st June for further evidence to be submitted and set the date of 24th July for the commencement of the reconvened hearing.

2. Additional Evidence

- 2.1 The Councils submitted additional evidence in relation to both housing land supply and viability in accordance with the specified deadlines.
- 2.2 The information on housing land supply updated the position to include the monitoring year 2012/13. It demonstrated that the land supply position in the

Norwich Policy Area (NPA) had improved significantly from that contained in evidence submitted to the earlier hearing (from 67.9% of required supply in March 2012 to 87.2% of required supply in March 2013). The submitted evidence is available at Evidence ref DV21. This evidence was further updated immediately in advance of the resumed hearing (see evidence ref DV35) updating some supply information to 15th July. This update demonstrated that planning consent for a further 2763 dwellings had been issued between the end of March and 15th July, meaning at the commencement of the resumed hearing there were outstanding planning consents for over 10,000 dwellings across the NPA. More than at any point since the adoption of the 1999 Norfolk Structure Plan.

2.3 In relation to viability testing the GNDP wrote to the Inspector on 31st May setting out a proposed approach to the work. The inspector responded on 3rd June with a number of comments and concluding that the approach appeared "sensible and appropriate". The viability report was submitted on 21st June. It can be seen on the website (see <u>evidence ref DV22</u>). In summary it concluded that:

"This exercise reveals that the development proposed in the Joint Core Strategy will be viable for developers. It also reveals that it is reasonable to conclude that there is likely to be sufficient viability to incentivise willing landowners to make the sites available for development. There is a considerable uplift across the board in relation to existing use values but in current market conditions on some of the sites margins may be insufficient to incentivise release in the short term, especially if a greater proportion of infrastructure costs are borne in early phases."

- 2.4 Alongside the additional evidence the Councils submitted 8 suggested Main Modifications to the JCS to address the concerns that had been discussed at the earlier hearing and in response to the updated evidence base (see evidence ref DV23).
- 2.5 Of the 8 modifications proposed, two related to chapter 7 of the JCS, the remainder related to its appendices. Although the modifications did propose changes to sections of the JCS that were not remitted by the previous Court Order they did not change the substance of the existing adopted JCS with regard to non remitted policies or proposals. The main modifications proposed by the Councils are summarised in the table below:

MM	Modification	Reason	
1	Change to existing para 7.16 and subsequent table	To clarify and update text about the level of growth that can take place in advance of confirmation of the NDR's delivery	
2	To introduce a new policy to guide implementation within the Broadland part of the Norwich Policy Area	To introduce the new PINS required model sustainable development policy and apply it to emerging proposals and introduce a policy requiring the production of a focussed local plan identifying alternative allocations for	

		growth should it become apparent that sufficient growth will not be deliverable in the Broadland NPA within the plan period.
3	Note added to existing Appendix 6 to make clear that trajectory is now out of date with regard to non-remitted parts of the plan	For clarity
4	Remove housing trajectories for Broadland part of the NPA from appendix 6	For consistency with MM5 below
5	Insertion of new Appendix 6a to insert revised and updated housing trajectories for the Broadland part of the NPA	Arising from the debate about housing supply and consistent with revised evidence submitted
6	Change to existing Appendix 7 to make clear that content is outdated in relation to non-remitted parts of the Plan and delete reference to infrastructure needed to support Broadland NPA proposals	For consistency with MM7 below
7	Insertion of new Appendix 7a to insert revised and updated implementation framework for the Broadland part of the NPA	Arising from the debate about infrastructure needed and up to date evidence
8	Addition of a number of new monitoring indictors	Arising from recommendations of the Sustainability Appraisal and new policy proposed in MM2

3. Resumed Hearing

3.1 The hearing resumed on 24th July and ended on 25th July. Taking place at Broadland DC offices. A number of further evidence statements were submitted by the Councils and other parties' both in advance of and at the hearings. This included some limited change to the suggested main modifications. All this evidence remains available for inspection on the website (see GNDP website).

- 3.2 During the hearings the Inspector indicated that with regard to suggested main modifications he was content with MM1, and MM3-7 as suggested by the Council's. He also indicated that at this stage he did not see any need for further main modifications on other aspects of the plan not identified by the Councils to make the Plan sound.
- 3.3 With regard to MM2 he indicated that he was not convinced the Councils proposals for MM2 adequately responded to need to boost housing land supply in the light of evidence on this matter and the deliverability of the Plan's proposals. Similarly he also indicated that he was not convinced that the proposals of other participants to address this issue were appropriate and indicated that he would be drafting a revised version of MM2 himself.
- 3.4 Although there was little debate about MM8, as two of the indicators proposed within the Councils proposed MM8 address the new policy proposed in MM2, the Inspector in redrafting MM2 required some consequential amendment to MM8.
- 3.5 Furthermore there was some debate regarding the adequacy of the Sustainability Appraisal (SA) particularly regarding the assessment of transport related carbon emissions resulting from the three possible Reasonable Alternatives identified in the SA process. At the hearings the Councils indicated that they accepted that it may be appropriate for the SA to be augmented to address this matter more explicitly and in more detail than it had done.

4. Main Modifications Consultation

- 4.1 Following the hearings the Councils have now published a Schedule of Main Modifications to the JCS for consultation, to allow representations to be made. A Sustainability Appraisal (SA) Addendum Report (including the further work on carbon emissions), Addendum to Habitats Regulations Assessment (HRA) and schedule of Additional (minor) Modifications to the submission document have also been published. The minor Modifications are proposed to correct typographical errors in the submitted version and are not considered to materially affect the plan.
- 4.2 All this material is available to download from the GNDP website (see <u>GNDP</u> <u>website</u>). Press notices have been placed and consultation letters issued. The consultation commenced on 9th September and lasts until 21st October. Although responses to the consultation come to the Councils it should be noted that the Examination process remains ongoing and the responses to the main modifications consultation will be considered by the Inspector and taken into account by him before he decides how to proceed.
- 4.3 At this stage all options remain open to the Inspector. He could reconvene the hearings to debate matters raised in the consultation response or could write his report on the basis of written submissions. At this stage it still remains open for him to decide that the plan is sound (with or without change) or unsound. However, the fact that the Inspector has proceeded with consultation on suggested main modifications does give some degree of confidence that the

submitted JCS is likely to be found sound with changes to the areas addressed by the suggested modifications.

5. Main Modification MM2

5.1 Main modification ref MM2 as drafted by the Inspector contains two new policies proposed to be introduced into the JCS. Both policies address the Broadland part of the Norwich Policy Area. Policy 21 inserts the Planning Inspectorate's model policy into the plan in a manner not dissimilar to that proposed in the Councils version of MM2. However, policy 22 introduces a new policy related to housing land supply. This is as follows:

"Policy 22: Action to ensure the delivery of housing land in the Broadland part of the Norwich Policy Area

In addition to the JCS review "trigger" set out in paragraph 7.18, if any Monitoring Report (MR) produced after two full years from the adoption of this part-JCS Local Plan demonstrates that there is a significant shortfall (as defined below) in the 5-year supply of housing land (plus the "additional buffer" required in current national policy) affecting the Broadland part of the Norwich Policy Area (NPA) as set out in the whole JCS, then the Councils will take the course of action specified below to address the identified shortfall.

The Councils will consider that a significant shortfall has arisen if the MR (produced annually) shows there to be less than 90% of the required deliverable housing land (as defined in current national policy).

In the event of an identified shortfall, the Councils will produce a short, focussed Local Plan which will have the objective of identifying and allocating additional locations within the whole NPA area for immediately deliverable housing land to remedy that shortfall, in accordance with the settlement hierarchy set out in paragraph 6.2 of the JCS. The Local Plan will cover such a time period as may reasonably be considered necessary for the delivery delay or shortfall (however caused) to be resolved."

5.2 This policy is significantly different from that proposed by the Councils. The relevant extract from the Councils suggested version of the policy for MM2 are set out below:

"If any annual monitoring report produced after three full years from the adoption of this plan demonstrates that there is likely to be a significant shortfall of deliverable sites for housing and/or employment growth in the Broadland part of the NPA a focussed Local Plan identifying alternative allocations for growth in the Norwich Policy Area for delivery before 2026 will be commenced unless:

a) Work has already commenced on a local plan to replace the Joint Core Strategy; or

b) Monitoring demonstrates any shortfall in the Broadland part of the Norwich Policy Area is likely to be addressed by delivery elsewhere.

Any focussed Local Plan will identify preferred allocations for growth in accordance with the settlement hierarchy set out in para 6.2 of the JCS."

- 5.3 It should be noted that the Councils have the ability to submit further representations on the suggested main modifications at this stage. However, it is suggested that as MM1 and 3-7 are essentially as accepted by the Councils at the hearings that the comments should be confined to MM2 and MM8 insofar as it is reflects MM2. The representation will need to be submitted by 5pm on 21st October.
- 5.4 With regard to the **next steps**, assuming that the Inspector does not feel it necessary to reconvene the hearing it is expected that the Inspector's report will be published in mid to late November. This is likely to mean that the Councils will be in a position to decide whether or not to adopt the Plan in December of January.
- 6.1 **Finance:** Costs of producing the part JCS are shared by the three local planning authorities. This report has no additional direct financial implications beyond existing budgets. However, the adjournment of the Public Examination and further work needed to inform did have costs associated with them not previously anticipated.
- 6.2 **Staff:** The part JCS is being developed with existing staffing resources in the four authorities and the GNDP.
- 6.3 (i) Property: Some of the authorities' land holdings could be affected by the part JCS but this is not a matter that should influence planning decisions.
- 6.4 **Section 40, Natural Environment & Rural Communities Act 2006:** The part JCS has to deliver significant growth within an environmentally sensitive context. The implications for the local environment are addressed in the Strategy and through the evidence base including the Sustainability Appraisal and Appropriate Assessment.
- 6.5 **Legal Implications:** Following the legal challenge and the issuing of the court order, legal advice has been taken throughout the process whilst preparing the part JCS to comply with the court order. The Regulations which accompany the preparation of a Development Plan Document and SA/SEA are to be adhered to. Failure to consider the Regulations and proceed in accordance with them could result in either the document being found unsound or legal challenge.

6.6 Human Rights: None

- 6.7 **Equality Impact Assessment (EqIA):** An Equalities Impact Assessment was completed to accompany the submission documents
- 6.8 **Section 17 Crime and Disorder Act**: As a high level strategy the JCS remitted parts has limited direct impact on crime and disorder. The JCS includes a number of policies that will help to address crime and disorder issues including those relating to design, community development and infrastructure. These will be expanded in subsidiary local development documents

Officer Contact

If you have any questions about matters contained in this paper please get in touch with:

Name	Telephone Number	Email address
Graham Nelson	01603 212530	grahamnelson@norwich.gov.uk

Norwich Area Transportation Strategy Implementation Plan Mike Jackson, Director of Environment, Transport and Development, Norfolk County Council

Purpose:

To inform GNDP of the updated Norwich Area Transportation Strategy Implementation Plan, which the County Council's Cabinet will be asked to adopt in October.

1. Background

The implementation plan for the Norwich Area Transportation Strategy was agreed in April 2010. The plan sets out the range of transport measures, together with their general intended phasing, for delivery over the short to medium term. Good progress has been made delivering the plan. The Plan has now been updated to take account of what has been delivered since 2010, and to reflect the latest position on future scheme delivery given progress with implementation and that the growth plans for the area are clear.

The update is not a new plan. Rather, it takes account of progress with scheme delivery, outlines the relationship between NATS schemes and the wider growth and development agenda, and takes account of the implications of emerging funding opportunities including the Community Infrastructure Levy. The major difference between the NATSIP adopted in 2010 and the update is in the phasing of delivery of the schemes. For example, the recent government awards of funding for better Bus Area and Cycle City Ambition has allowed significant acceleration of delivery on schemes.

The key features of the Implementation Plan are:

- City centre improvements
- A bus rapid transit (BRT) network
- A core bus network, integrated ticketing and information
- A package of cycling and walking improvements
- Specific rail service improvements
- Smarter Choices initiatives, like travel planning
- The highway network
- The Northern Distributor Road.

The updated Implementation Plan is included as the Appendix. Norfolk County Council's Cabinet will be asked to adopt this update in October, and it will be reported to the Norwich Highway Agency Joint Committee in September. The Plan will set out the overall basis for scheme delivery across the Norwich Policy Area over the next 10-15 years. A detailed, two-year programme of schemes for delivery will be rolled-forward each year, which County Council Members will be asked to agree annually as part of the annual Local Transport Plan capital programme.

2. Role of the GNDP

The GNDP partners will be the main delivery bodies for the plan.

Recommendations

The GNDP is invited to:

I. Note the contents of this report

Norwich Area Transportation Strategy Implementation Plan Update 2013

CONTENTS

1. Introduction	Page 1
2. Background	Page 1
3. NATS and growth	Page 2
4. Progress on delivery	Page 7
5. Looking ahead	Page 11
6. Monitoring	Page 24
Appendix 1	Page 26
Schemes delivered in the NATS area since 2008	
Appendix 2 Agreed Capital Programme	Page 42
(NATS area) 20013/14 & 2014/15	

1. Introduction

1.1. The Norwich Area Transportation Strategy (NATS) has evolved and delivered improvements over a number of years. NATS4, the latest version of the Strategy, was adopted in 2004 and its Implementation Plan (NATSIP) was adopted in March 2010. This NATSIP Update identifies progress on delivery, sets out the current and emerging programme, and highlights the relationship between NATS schemes and the wider growth and development agenda. It takes account of the implications of emerging funding opportunities including the Community Infrastructure Levy.

2. Background

- 2.1. NATS and its Implementation Plan do not exist in isolation. They have been developed alongside and deliver the transport element of the wider sustainable development agenda for the Norwich area as expressed through the Joint Core Strategy for Broadland, Norwich and South Norfolk (JCS) and the Greater Norwich Economic Strategy. Integration of these strategies has been greatly aided by the close working relationship between the County, City and District Councils through the Greater Norwich Development Partnership.
- 2.2. NATS4 provided a baseline for the development of the JCS. The more detailed proposals in the Implementation Plan were developed alongside the JCS to support its policies and proposals. This was a two way process and the opportunity was taken in 2010 to realign a number of NATS policies with the JCS. The JCS was submitted in late 2009 and adopted in March 2011¹. The

¹ Following a legal challenge, part of the JCS relating in particular to the North East Growth Triangle was remitted. This text has been re-submitted and was subject to an examination in public in May and July 2013.

Greater Norwich Economic Strategy was also developed in the same period and adopted in 2009. These strategies complement and support each other to deliver sustainable development across the area.

- 2.3. The key features of the Implementation Plan are:
 - City centre improvements
 - A bus rapid transit (BRT) network
 - A core bus network, integrated ticketing and information
 - A package of cycling and walking improvements
 - Specific rail service improvements
 - Smarter Choices initiatives, like travel planning
 - The highway network
 - The Northern Distributor Road.
- 2.4. While NATS and its Implementation Plan are particularly focussed on the Norwich Policy Area, by improving sustainable access to the area, they also support growth and development more widely across Norfolk.

3. NATS and growth

- 3.1. The Norwich area has seen significant growth over a number of years. The last major improvement to transport infrastructure was the A47 southern bypass which opened in 1992. Subsequently, the Park and Ride network was developed to serve trips from outside the urban area accessing the city centre. More recently the "public transport major" scheme, which included the redevelopment of the bus station, was delivered in the city centre. Progress has also been made on delivering bus priority, particularly on the Dereham Road and Newmarket Road, using capacity released by the bypass. In this period, since the beginning of the 1990s, the area has developed and grown. In particular:
 - An estimated 25,000 new dwellings have been developed in the NATS area and the population has increased by about 40,000
 - the number of jobs is estimated to have grown by around 25-30,000 across the three districts as a whole (with over 100ha of employment land developed since 2001 alone)
 - major business park development has taken place at Costessey and, in particular, Thorpe St Andrew
 - Castle Mall and Chapelfield shopping centres have been developed and the city centre has become a national top 10 shopping destination
 - The Norfolk and Norwich hospital relocated to Colney and expanded. The neighbouring University of East Anglia (UEA) has also expanded with student numbers more than doubling.
- 3.2. Growth is continuing. Taking account of changes since its base date of 2008, the JCS targets the delivery of around 30,000 dwellings and a similar number of jobs in the NATS area between 2012 and 2026.
- 3.3. NATS has already brought major improvements to transport provision and the environment that benefit thousands of people who live, shop and work in and around Norwich. However, our transport system is under strain, and pressure will increase over time. NATSIP has been developed to deliver the required

step-change in transport provision to realise the full potential of NATS and cater for the transport needs of a vibrant and growing regional centre. The Implementation Plan is fundamental to delivering economic growth and meeting key objectives such as those relating to climate change, growth and regeneration, improved accessibility, quality of life and health and improved safety and security.

- 3.4. While NATS is a package of interdependent measures with a strong focus on public transport, cycling and walking, the Norwich Northern Distributor Road (NDR) plays a key role in delivering both the transport strategy and the JCS. The NDR is required to strengthen a transport infrastructure which fails to meet current needs and is inadequate to support the long-term future of the city. It is fundamental to delivering a wide range of outcomes. It will stimulate economic growth, reduce rat-running from unsuitable roads in villages and from new and existing residential areas, and improve accessibility. It will relieve congestion on existing roads including the outer ring road. By freeing up capacity on radial routes, the NDR and complementary transport schemes enable priority measures to be introduced for buses, walking and cycling, significantly improving accessibility, quality of life and opportunities to support economic growth. The NDR is necessary to cater for multi origin/destination orbital trips which inherently cannot be dealt with by public transport. Access to existing and planned strategic employment areas, such as Norwich airport and Broadland Business Park, will be significantly improved as a result of the NATS Implementation Plan.
- 3.5. The NDR, with its associated NATS measures, does not simply provide for the quantum of planned growth, it underpins the opportunity to deliver a high quality living environment in sustainable developments based around walking, cycling and public transport.

3.6. Current/emerging development "hotspots"

3.7. Table 1 identifies locations where significant scales of development are underway or are expected to start in the near future. It highlights the key strategic NATSIP infrastructure schemes that support these locations, many of which are already being implemented or are programmed. While NATSIP projects are also required to serve existing communities, destinations and businesses, information on concentrations of new growth will help prioritise new investment in the medium term.

Location	Scale (from 2013)	Status	Key supporting NATSIP infrastructure	Comments
All locations w	ill need to be supp	orted by investm	nent in the strategic cycle netwo	rk.
Costessey : Queens Hills,	Up to 1,900 dwellings	Under construction	Dereham Road BRT corridor Longwater junction Grapes Hill bus lane Chapel Field North two-way bus operation	June 2013 – 1,140 dwellings occupied
Costessey : Lodge Farm	983 dwellings	Phase 1 - Under Construction Phase 2 – Application and preferred allocation	Dereham Road BRT corridor Longwater junction Grapes Hill bus lane Chapel Field North two-way bus operation	August 2013 – 381 dwellings occupied
Easton	900 dwellings	Preferred option allocation	Dereham Road BRT corridor Longwater junction Grapes Hill bus lane Chapel Field North two-way bus operation	Easton is also identified as the potential location of a commercial development of a 'food and farming hub'
Bowthorpe : Three Score	1,000 dwellings	Permitted	Dereham Road BRT corridor Earlham Rd core bus route	Limited scope for significant bus infrastructure on the Earlham Rd corridor

			Grapes Hill bus lane	
			Chapel Field North two-way bus operation	
Norwich Research Park	165,000m2 commercial	Approved	Earlham Rd core bus route Chapel Field North two-way bus operation	Limited scope for significant bus infrastructure on the Earlham Rd corridor. Potential for alternative provision via UEA core bus route and/or Newmarket Rd
Cringleford	1,000 dwellings 1,200 dwellings to be allocated	Under construction	Newmarket Road BRT corridor Thickthorn junction	August 2013 – 443 dwellings occupied
Hethersett	1,200 dwellings	Approved subject to S106	Newmarket Road BRT corridor Thickthorn junction	
Wymondham (various)	2,200 dwellings	Under construction, permitted, applications, allocations tbd	Newmarket Road BRT corridor Thickthorn junction Wymondham local measures	August 2013 – 372 dwellings occupied at various locations
Poringland	720 dwellings	Under construction or permitted	Trowse/Bracondale core bus route	August 2013 – 199 dwellings occupied

Trowse/Norwich Deal Ground	744 dwellings	Permitted	Trowse/Bracondale core bus route	594 dwellings in Norwich 150 dwellings in South Norfolk
Broadland Business Park/St Andrews Park and Broadland Gate	40ha+ commercial Application for 12,750m2 B1 redevelopment of ex-hospital	Permitted extensions and undeveloped plots	Yarmouth Rd BRT corridor Postwick Hub junction improvement NDR	Postwick Hub has funding and planning permission. Subject to the successful outcome of the SRO Public Inquiry, implementation will commence this year.
Thorpe St Andrew: Brook Farm	600 dwellings	Permitted	Plumstead Rd core bus route NDR	
Sprowston : Home and White House Farms	1,233 dwellings	Permitted	Wroxham Rd core bus route NDR	
North Sprowston and Old Catton	3,500 dwellings c26,000m2 commercial	Application	N Walsham Rd core bus route Wroxham Rd core bus route NDR	In the longer term the area could also be served by the Salhouse Road BRT corridor
Norwich International Airport	100,000m2 (39ha) commercial	Permitted	Cromer Rd BRT corridor NDR	
Hellesdon Hospital/Golf Course	1,100-1,300 dwellings	Preferred option allocation	A1067 Fakenham Road BRT Corridor NDR	

4. Progress on delivery

4.1. Introduction

- 4.2. This section of the report identifies which schemes have been delivered and how they contribute to the overall strategies for transport and growth in the area. A more complete breakdown of schemes is included in Appendix 1.
- 4.3. Major progress on delivery has been made with some significant projects completed or underway. However, since 2010 delivery has been affected by reduced local transport budgets. Overall, available spending by the County Council on integrated transport has reduced from just over £11m countywide in 2009/10 to £2m annually from 2011/12, and there has been a general fall in funding from other sources as development dropped off during the economic downturn post 2008.
- 4.4. Although these severe pressures on funding have affected delivery and resulted in a need to re-evaluate projects – especially of more costly schemes – the authorities have been able to limit impacts by for example securing funding from other sources including successful bids and is now gearing up to deliver a raft of measures that will ensure major step-changes in the NATS area. Section 5 details the future delivery programme.

4.5. City Centre

- 4.6. The focus of NATS within the city centre is to reduce the impact of traffic and make it a more attractive place for business, retail and visitor experiences. Between 2005 and 2007 major progress was made through delivery of the new bus station and bus priority measures within the city centre. These measures meant that buses from the north no longer had to make a major diversion around the city's one-way system. Delivery since 2008 has focussed on consolidating these major improvements; overcoming air quality problems; improving travel information and ticketing, and continuing to improve the city's environment for people on foot or bicycle.
- 4.7. During 2008/9 the first Low Emission Zone outside of London was launched in Castle Meadow to overcome air quality problems. A number of measures were required including exhaust emission standards, requiring stopped buses to switch off their engine, and Eco-Driving training. St Augustines Street, in the north of the city centre had also been declared an air quality management area, and was suffering from a number of derelict vacant buildings on the historic street. Major changes to the traffic flow were implemented, comprising the St Augustines Gyratory. Monitoring has shown increased economic activity and modest improvements to air quality along the street.
- 4.8. The accessibility of the city has been greatly enhanced for pedestrians and cyclists including through the provision of two new bridges over the river, one off Barrack Street near the law courts and one between Riverside and King Street near Dragon Hall. Both open up direct pedestrian and cycle routes into the city centre and are well used.

4.9. **Bus Rapid Transit and the bus network**

- 4.10. A major strand of the NATS Strategy and Implementation Plan is a bus-based public transport system linking major facilities (such as employment centres or the university) with existing residential areas or planned growth areas. This incorporates up to six Bus Rapid Transit routes, with other well-used routes that link major services and facilities being identified as Core Bus Routes.
- 4.11. Since 2008 staged implementation of Bus Rapid Transit has started, beginning with its roll-out on the Dereham Road corridor. Bus stops have been upgraded and bus priority introduced. BRT will ultimately extend to the strategic employment / retail location at Longwater; see Section 5. On Newmarket Road, the length of bus priority has been extended, and the inbound bus way is now operational for the full 24 hours.
- 4.12. There has also been a focus on bringing bus stops across the city up to a suitable accessible standard, comprising raised kerbs and bus stop clearway markings. Further major improvements will be made through the Better Bus project, dealt with in Section 5 Looking Ahead.
- 4.13. The County Council has continued to operate Park and Ride and has introduced several new initiatives to further promote and encourage its use including Tweet and Ride and marketing of Park and Ride to those within 5km. These are dealt with in Section 4.24 Smarter Choices.

4.14. Cycling and Walking

4.15. Cycling and walking provision has been a major focus of delivery for the County Council. Within the Norwich area delivery has been targeted at safer and healthier links between schools and nearby residential areas, joining up the networks within the city and providing necessary facilities such as road crossings or footways (pavements). This latter delivery is targeted on the villages and towns outside the urban area to link services and facilities by foot.

4.16. Cycling

Partners across the city, including the County Council, Norwich City, Broadland and South Norfolk Councils, and cycling groups agreed a cycle network linking major locations such as the city centre and University. An innovative cycle map printed on untearable, water-proof paper was launched showing the network.

- 4.17. Infrastructure delivery is now focussed on this network and has included the city centre to airport route, where contra-flow facilities were provided on Duke Street to allow cyclists to travel into the city against the general flow of traffic. A major part of the hospital to city centre to Heartsease pink pedalway was delivered across Mousehold Heath, including traffic calming and better crossing facilities on Gurney Road.
- 4.18. Elsewhere, delivery has included making the general road environment safer and more convenient for cyclists through advanced stop-lines at traffic-signalcontrolled junctions, improved cycle route facilities and cycle parking. Many of the road crossings and Safer and Healthier Journeys to School initiatives delivered (see below) include facilities for cyclists. A cycle hire facility was launched in 2013 at Norwich Station by the train operator.

4.19. Walking

Since 2008, 20 road-crossing schemes, 17 walking schemes (eg lengths of new pavements), and 32 Safer and Healthier Journeys to School initiatives have been delivered. This last heading covers a variety of different types of schemes to make it easier for children to travel sustainably to school including new crossings, new pavements or traffic management schemes. These schemes had been identified by school communities and included in their school travel plans.

The schemes have been delivered right across the Norwich area including within the city centre, the built-up area and in the surrounding towns and villages.

4.20. Rail

- 4.21. Rail services are not provided by the local authorities. Train services are provided by private companies on a franchise basis with the companies providing at least the minimum level of service specified by government. Infrastructure like the tracks is maintained and improved by Network Rail. The County Council works in partnership with the rail industry, government, community rail partnerships and others to secure and deliver improvements.
- 4.22. Since 2008, the County Council and rail industry has delivered the following major measures:
 - Wifi on Norwich to London trains
 - Measures to reduce carbon usage on the Bittern Line
 - Public transport interchange improvements in Norwich and Wymondham including a 100 space car park, and pedestrian and cycle improvements
 - Electronic signage and public address systems at Wymondham and Attleborough
 - Train services have become more reliable and punctual
 - Longer Norwich to Cambridge trains to cope with increasing numbers of passengers
 - Ticket sale machines, cycle hire and ticket barriers at Norwich station
 - Norwich to Cambridge line resignalled
 - Replacement of the overhead line equipment on the Norwich to London line.
- 4.23. Community Rail Norfolk, which oversees the work of the Community Rail Partnerships on the Bittern and Wherry Lines, has been set up. The County Council is represented on the board and continues to provide funding for specific projects including printed and electronic information (eg a line guide).

4.24. Smarter Choices

- 4.25. Smarter Choices describes activities that help and support people in their travel, with a particular emphasis on walking, cycling and public transport. The County Council is supportive of such measures and carries out the activities itself, or provides funding or works in partnership with others on their delivery. Because these measures are funded from revenue rather than capital budgets they are not included in the schemes listed in Appendix 1.
- 4.26. These activities are described elsewhere and include:
 - Bike map

- A printed guide to the two community rail lines
- Park and Ride promotions
- Travel Plans for residential and business developments
- Road Safety campaigns and initiatives
- Printed and electronic travel information
- Support of Norfolk Car Club with new cars being added in Norwich.

4.27. The Highway Network

- 4.28. The major road network is important to ensure the continued economic vitality of Norwich and the wider area. Our priority is to improve the trunk road links into the city and manage the effective operation of the local road network.
- 4.29. Because the County Council is not responsible for trunk roads we work with government and the Highways Agency to secure and deliver improvements. We raised the profile of the A11 and influenced government's 2010 decision to complete the dualling; now underway and due to be completed by the end of 2014. Our focus is turning to the A47 where we have raised the road's profile with government, presenting a Business Case setting out the economic benefits from focussed improvement schemes.
- 4.30. Major improvement works have been undertaken on the ring roads. On Norwich Inner Ring Road we have remodelled the existing junctions at Barrack Street and Whitefriars roundabout to increase capacity, reduce congestion and improve the punctuality of bus services, together with measures to enhance safety for pedestrians and cyclists. On the outer ring road, junction improvements have been carried out at Mile Cross Lane / Catton Grove Road.
- 4.31. A raft of other measures have been completed, often in association with development, including a mini roundabout at Taverham, road widening and junction improvements on the A1074 at Costessey, junction capacity improvements at the Newmarket Road / Eaton Road junction, and junction upgrades to traffic signals, A140 Ipswich Road / B1113, Keswick.

4.32. The Northern Distributor Road and Postwick Hub

- 4.33. The NDR is a key element of the NATS Implementation Plan, allowing delivery of the full range of NATS measures.
- 4.34. Government confirmed in December 2011 that it was providing £86.5m towards the cost of the NDR and Postwick Hub junction. In April 2012 the County Council agreed to take it forward as a single, dual carriageway scheme as far as the A1067, agreeing in principle funding of up to £40m to underwrite the full costs of the NDR and its related measures.
- 4.35. The Postwick Hub has planning consent and a Public Inquiry for the Side Roads Order has recently concluded. In December 2012 the County Council agreed to seek permission for the NDR, including Postwick Hub, as a Nationally Significant Infrastructure Project (NSIP) under the terms of the Planning Act 2008. This approach is for projects which are of national significance due to their impacts on the national trunk road network. The NDR, including Postwick Hub, falls within this. In August 2013 the Secretary of State for Transport confirmed that in his view the NDR is nationally significant and directed that it should be treated as development for which development consent is required

following recent changes to legislation that would otherwise have seen the NDR fall outside the scope of the NSIP regime set out in the 2008 Act.

The main benefit of following the NSIP route is that it should see the planning process completed in time for a 2015 start of construction. The NSIP route for the NDR would also mitigate the risk of a failure of the Postwick Hub inquiry process by including Postwick Hub within the application. This approach respects the independence of the Postwick Hub inquiry process but keeps open the opportunity to pursue the Postwick scheme at an early opportunity to boost the local economy, which was always the objective.

5. Looking ahead

5.1. Introduction

- 5.2. There are a number of challenges that the transport system will face in the next few years. Norwich will continue to grow and needs to remain an attractive place given the planned large increases in housing and jobs. It will also need to keep pace with other cities as they develop and change in order to compete and retain its place as one of the UK's top retail and business centres. Transport has an important role in this. The momentum built up through ongoing NATS delivery over many years needs to be kept up. Our plans aim to make sure that the transport system is able to accommodate the city's growth and that the transport system does not become a blockage to business investment or have a negative impact on the cultural and social development of the Norwich area. Transport improvements aimed at delivering growth also serve and benefit existing communities.
- 5.3. This report updates the NATS Implementation Plan 2010 to the current position: summer 2013. This is not a new NATSIP. Instead it takes account of progress made since 2010 and sets out the proposed approach and phasing of future delivery. The exact detailed delivery programme may change as we continue to take advantage of opportunities (which might result in some schemes being delivered earlier than envisaged), or have to put back schemes for reasons including lack of available funding.
- 5.4. The agreed, two year capital programme for the NATS area is included in Appendix 2. This detailed programme will be rolled forward each year.

5.5. City Centre

5.6. Long-term overview

The city centre remains the key focal point for a wide range of activity not only for Greater Norwich, but also for a much wider area stretching across East Anglia. The JCS sets out that Norwich city centre will build on its importance for key economic sectors including financial and general insurance services, retailing and creative and media industries, and that it will continue to be a UK 'top-10' retail centre.

5.7. The NATS Implementation Plan envisaged some radical changes to the city centre's transport system. These are aimed to improve the environment of the city, making it easier for people to get about by all modes, and to ensure that the transport system can support delivery of the JCS and does not become a

constraining factor in Norwich's development.

The plans and anticipated phasing of delivery are shown below.

- 5.8. **1st phase** (being undertaken during the next two years using secured funding):
 - Removing general traffic from St Stephens Street and bus-only on Surrey Street
 - Two-way bus, and deliveries and access-only on Chapel Field North.

Although NATSIP had originally envisaged St Stephens Street and Chapel Field North would not be delivered until later in the plan period, there was an opportunity to secure government funding for early delivery of these two key schemes. Together, the two schemes will make a huge step-change in the core retail area, removing barriers to pedestrians caused by through car traffic.

- 5.9. **2nd phase**
 - Closure (pedestrianisation) of Westlegate
 - Golden Ball Street and Farmers Avenue two-way for general traffic
 - Removal of traffic from Gaol Hill and Exchange Street.

These schemes are not currently programmed but can be undertaken prior to delivery of the Northern Distributor Road. Westlegate pedestrianisation has been a long-standing ambition of many businesses within the city centre, particularly major retail stores who see removal of traffic as vital to reinvigorate the street and create a joined-up modern shopping thoroughfare linking John Lewis with the department stores on Rampant Horse Street, Chapelfield shopping centre and the market place. If this is done, Golden Ball Street and Farmers Avenue will need to be made two-way to allow access to Castle Mall car park.

Improving the shopping environment by removing traffic from Gaol Hill and Exchange Street depends on support from the affected interests in that part of the city. Further work to understand the traffic implications of closing these roads will also be needed.

5.10. Last phase

- Buses only in both directions along Prince of Wales Road
- Rose Lane two way for general traffic
- Market Avenue: southbound for buses only; northbound for all traffic
- Agricultural Hall Plain two-way for buses only
- Tombland public realm improvements to reduce traffic dominance.

These schemes complete the major changes in traffic movement envisaged as part of the NATS Implementation Plan. They complete the bus-only route between the train station and bus station and significantly restrict general traffic making through city centre movements. Because they will mean longer distance traffic going through the city centre will have to reroute, they cannot be completed until after completion of the NDR. The NDR takes traffic off existing routes, freeing up capacity to allow re-routing away from the city centre.

5.11. Figure 5.1: City Centre Proposals



Pedestrian only

General traffic

5.12. **Proposals for buses**

For buses, we plan new routes to spread movements away from congested roads and create more room for buses to stop. These new routes – described above – will be more direct and help buses avoid congested parts of the inner ring road. Two way bus movements on Chapel Field North (complemented by a new bus lane along Grapes Hill) will allow buses a direct route into the heart of Norwich from the west and south– avoiding the busy Chapel Field Road section of ring road – and cut the numbers of car movements on Theatre Street and Rampant Horse Street. These roads are in the core retail area and currently the amount of traffic on them makes it difficult for people to get between the historic market place and lanes area to the modern Chapelfield and St Stephens Street shopping areas.

5.13. Proposals for pedestrian and cyclists

Within the city centre most trips are made on foot and it is important that people can get about easily. We need also to ensure that the transport system does not dominate the city's heritage assets.

Our plan is to reduce traffic on streets used mostly by people on foot keeping

traffic volumes and speeds low. Traffic that needs to use the city centre will be able to do so, but will be rerouted away from streets most used by pedestrians.

5.14. One way systems and pedestrianisation in the centre can make it difficult for cyclists to move around the city. Our plan is to create cycling routes across the centre of town. We want to allow cyclists to use some one-way streets in both directions and change the restrictions on pedestrianised streets to allow bikes to use them at certain times. This will be outside the busy main part of the day when they are well used by people on foot.

5.15. **Proposals for general traffic and delivery vehicles**

It is vital to ensure that drivers making deliveries or on business can get to premises, and that cars can get to city centre car parks. The major changes to the street patterns will ensure that these key functions can continue.

5.16. Delivery over the next two years (April 2013-15)

- As part of our Better Bus Area project, work is on-going to deliver the Chapel Field North and St Stephens Street / Surrey Street measures
- Continuing to implement bus stop improvements with new stops and additional electronic information
- Review and amend the restrictions on pedestrianised streets to harmonise time-periods and allow cycling when loading is allowed.

5.17. **Delivery post 2015**

- See benefits of reduced traffic in the city centre as a result of the Northern Distributor Road opening
- Improve the shopping environment by removing general traffic from Exchange Street and Gaol Hill
- Consolidate car parking by closing some of the smaller car parks located in the middle of the city centre and replacing them with parking on the edge
- Improve traffic and bus circulation by making Prince of Wales Road twoway for buses only, and Rose Lane two-way for general traffic.

5.18. Bus Rapid Transit and the bus network

5.19. Bus Rapid Transit

Bus Rapid Transit (BRT) aims to deliver a step change in the speed and quality of public transport services linking major existing and growing residential locations with the city centre and strategic employment areas. BRT routes will incorporate the practicable maximum of bus priority, although this will be limited by the historic narrow streets and a road network that has evolved over time. BRT will include high quality branded stops and vehicles and frequent services on a 'turn up and go' basis. At the end of the routes BRT services are likely to fan-out and serve different destinations and routes.

We are negotiating a voluntary quality bus partnership – a Bus Charter – with the main operators who provide the vast majority of services. This will mean that all passengers will be able to benefit from a clear commitment to deliver an agreed highest quality of service.

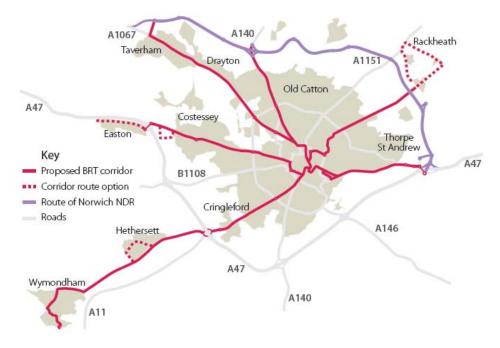
- 5.20. Up to six BRT routes are planned. These are, in the general order of their delivery:
 - Dereham Road
 - Newmarket Road

- Yarmouth Road / Thorpe Road
- Salhouse Road / Gurney Road
- Cromer Road / Aylsham Road
- Drayton Road.
- 5.21. The timing of works will depend on a number of factors: passenger demand from existing or new markets (eg housing growth areas); the availability of funding; and the ability to deliver the appropriate bus priority measures, most notably affected by delivery of the NDR. In order to support sustainable development it will be important to try to bring forward enhanced public transport provision to support early phases of growth.
- 5.22. BRT is being rolled-out first on Dereham Road where good progress has already been made. Implementation of further sections will be brought forward in conjunction with the proposed major housing growth (circa 1,000 houses) at Easton, also completing the BRT link to the Longwater employment area, the Showground and a proposed food hub.
- 5.23. On the Newmarket Road corridor, major growth has been identified in Cringleford, Hethersett and Wymondham, and further afield at Attleborough and Thetford. Significant employment sites are also located along, or adjacent to, this corridor including the Hethel Engineering Centre, Lotus, and the Norwich Research Park/UEA/Hospital cluster. Sites for this growth are being identified and beginning to come forward with a number of planning permissions in place.

A placemaking exercise has been completed identifying the major requirements for BRT. Within the built up area the bus priority measures are largely complete.

- 5.24. The full benefits of BRT on the Yarmouth, Salhouse, Cromer and Drayton Road corridors can only be realised after NDR opening. The necessary levels of physical bus priority can be provided only once levels of general traffic are reduced following the opening of the NDR. Timing of delivery will depend to a large extent on when growth proposals are identified and brought forward. The most advanced growth proposals are at North Sprowston and Old Catton and will require investment in the core bus routes on Wroxham and North Walsham Roads.
- 5.25. The roll-out of high quality public transport improvements will be kept under review bearing in mind in particular the passenger market. The exact nature, timing and type of improvement may need to evolve taking such factors into account.

5.26. Figure 5.2: Bus rapid transit routes



5.27. Core Bus Routes

Improvements on other, non-BRT corridors will focus on smaller-scale works to alleviate congestion and focus particularly on junctions where buses can be given additional priority through traffic signals and by using short lengths of bus lane. Improvements to bus stops and information provision will be provided.

5.28. Park and Ride

A complete network of Park and Ride sites around Norwich already exists and these currently have spare capacity to accommodate future growth. A planned doubling in size of the site at Postwick will follow the construction of the Postwick Hub junction improvement from 2015. A future additional site at Trowse will be kept under consideration for possible delivery as and when it can be demonstrated that there will be sufficient demand. The option of other additional sites – eg at Drayton – has been considered previously and rejected. Smart electronic ticketing will be introduced from autumn 2013 and highway signing on the approach roads to the city will be installed late 2013/ early 2014.

5.29. Other measures

We were successful in our bid for funding under Better Bus Areas. Worth £2.9m in total, it allows fast tracking of a range of NATSIP schemes, bringing benefits to bus users, cyclists, pedestrians, coach, taxi and car users. The funding will allow improved ticketing, information and signage, new infrastructure and changes to traffic management in the city to assist public transport.

The main infrastructure measures include removing general traffic from St Stephens Street, a new up-hill bus lane on Grapes Hill, improved interchange between bus and rail at Norwich rail station, bus shelter enhancements, bus stop upgrades along all key transport corridors, new electronic signage at transport interchanges, smart ticketing on Park and Ride, and a review of traffic signalled controlled junctions and upgrade to traffic light priority for buses. This will be supported by a range of other measures including a smarter choices campaign and improved information and ticketing.

5.30. Smart card ticketing will be introduced on all buses as part of a three-year pilot, as a precursor to a national roll out. This £2.5 million pilot has been funded by government as part of their commitment to ensure all buses in England are smart enabled.

5.31. Delivery over the next two years (April 2013-15)

- New up-hill bus lane on Grapes Hill, removal of general traffic from St Stephens Street and two-way bus operation on Chapelfield North
- Start of implementation of BRT on Newmarket Road
- Smart card ticketing introduced across the network
- Upgrade bus stops and travel information
- Upgrade ot interchanges at the bus station, UEA and hospital.

5.32. **Delivery post 2015**

- Work with partners on developing BRT transit between the city centre and areas of new and existing housing
- Upgrade core bus routes
- Upgrade interchanges.

5.33. Cycling and Walking

5.34. Our focus will be to continue to join-up the facilities on the identified cycle network, improve walking and cycling links that connect major facilities (especially to schools) and implement schemes at casualty hotspots.

5.35. **Cycling**

Across the whole of Norwich we will look to build-in features that make cycling easier. This could include advanced cycle stop lines at traffic lights or allowing cyclists to legally make manoeuvres not allowed for other vehicles such as banned turns at junctions or being able to cycle both ways on one-way streets. A particular focus will be to deliver the seven pedalways identified in the cycle network plan over the coming 10-15 years.

- 5.36. Norwich City, Broadland District, South Norfolk and the County Council made a successful bid for Cycle City Ambition Grant. The bid's focus is on the south-west quadrant and linking this to new growth areas in the north east quadrant and Broadland Business Park. In the south west there are major hubs including the Norwich Research Park, the University of East Anglia and Norfolk and Norwich University Hospital, and planned growth at Hethersett, Wymondham and Cringleford. Infrastructure measures will be supported by campaigns, marketing and publicity to encourage and support cycling. Delivery will start this year and by September 2015 the pink pedalway should be complete.
- 5.37. We were also successful with our bid to improve locations with a number of cycle casualties. Schemes will be implemented during 2013/14.

5.38. Walking

For pedestrians, we will continue to put in zebra, traffic lights, or central island road crossings and make conditions better for people on foot. Our priorities will be on measures where there is strong public need and at sites with a history of road traffic casualties. There are opportunities to deliver public realm improvements in areas such as Tombland, as part of delivering the city centre proposals. Phasing of schemes will be dependent on funding and delivery of complementary works.

5.39. Delivery over the next two years (April 2013-15)

- Various cycle route improvements including cycle signing on orange route, Palace Street cycle lane, Thorpe Road, Wymondham Harts farm cycle link
- Henstead Road Hethersett footway links to development
- Various road crossings including Bluebell Road by North Park Avenue and Hall Road south of Queens Road
- Implement the Cycle Ambition project including the eight mile route from the south west (including NRP/Hospital/UEA cluster) via the city centre to Rackheath, a 20mph zone across the city centre and simplification and clarification of the rules governing cycling in the city centre.

5.40. **Delivery post 2015**

- Continue to develop and implement the cycle routes from the city centre to major destinations, and make cycling easier and safer by continuing to put in measures like advanced stop-lines at traffic lights. Our proposed programme for the cycle network is in the following route order: Blue, Green, Yellow, Red, Orange then Purple Routes. We would not stick rigidly to this sequence if development activity presented an opportunity to accelerate the creation or upgrading of parts of the network.
- Implement public realm improvements as funding allows.

5.41. Rail

- 5.42. Our main focus is on promoting and securing the improvement of strategic connections and upgrades to the commuter services into Norwich. We will continue to work with the rail industry and contribute to, or fund, smaller projects on the rail network where funding allows. We also remain committed to the Community Rail Partnerships in the county.
- 5.43. Our current focus is to influence the major decisions being taken about renewal of the franchises for train services, and agreement about the 2014-19 capital spending programme for Network Rail. The priorities are:
 - Faster journey times, more capacity and better quality travel experience Norwich-London
 - Completely refurbished, or new, trains on other routes
 - ½ hourly frequencies between Norwich and Cambridge, with an extension of the service to Stansted Airport and – perhaps in the medium to longer term – ½ hourly frequencies between Norwich and Sheringham
 - Improvements at stations: priorities include accessibility improvements at Wymondham to ensure all passengers can get to both platforms
- 5.44. Government and the rail industry have not yet made decisions about their spending programmes either in the short or longer terms. The following is our best estimate of what might be delivered during the relevant periods.

5.45. Delivery over the next two years (April 2013-15)

- Commitment secured for rolling stock on the Norwich to London line (preferably for new stock)
- Improvements to stations and station facilities

- Completion of the renewal to the overhead line equipment on the Norwich to London line, improving train service reliability
- Feasibility study into new stations at Broadland Business Park and Postwick.

5.46. **Delivery post 2015**

- Bow Junction scheme to provide additional track infrastructure to allow additional trains to serve London Liverpool Street on the Great Eastern Mainline, to be delivered during 2014-19 spending programme
- Feasibility into further additional track infrastructure (suggested as a fourth line in the Chelmsford area) to allow additional trains to serve Liverpool Street. Feasibility undertaken to allow delivery in the 2019-24 period
- Delivery of linespeed improvements on Norwich to London line to allow faster train journeys
- Service improvements including half hourly frequency of Norwich to Cambridge trains
- Investigations into the feasibility of in the longer term new passenger services between Dereham and Wymondham.

5.47. Smarter Choices

- 5.48. Smarter Travel Choices play an important role in supporting modal shift from car to more sustainable modes and delivery will be further rolled out as part of the NATS Implementation Plan, subject to funding. Successful funding bids such as Better Bus Area and partnership working gives confidence about ongoing delivery, based around the themes of helping employees get to work, sustainable transport and casualty reduction.
- 5.49. Highlights of future delivery include the Better Bus Area initiative that will see employees at businesses and business parks able to access live travel information from their desktops. Also, employees and residential developments will benefit from personalised travel planning, and a business travel 'tool kit' is being developed to provide businesses with comprehensive travel information.

5.50. Delivery over the next two years (April 2013-15)

- Live travel information on employees' desktops at key businesses.
- Personalised journey planning for residential and business developments
- Continued implementation of travel plans at new developments
- Roll-out of a business travel 'tool kit' as part of Better Bus Area
- Road safety education and training.

5.51. **Delivery post 2015**

- Continue travel planning work
- Continue a range of smarter choice delivery based around NATSIP capital programme delivery
- Continue road safety education and training

5.52. The Highway Network

5.53. NATSIP aims to ensure that the road system is as efficient and effective as it can be and can cope with the added traffic from housing and jobs growth. We are doing this through a number of means, not least by working with partners such as the Greater Norwich Development Partnership where infrastructure

constraints holding back housing and jobs growth have been identified. We are working on how to overcome these, making sure that future plans look at issues holistically and plan the transport network to help deliver the wider growth plans. Much of our focus over the next two years will be continuing to work through infrastructure constraints to bring economic benefits to the Norwich area, focussed around the major road network in areas of larger-scale growth.

- 5.54. The Norwich Northern Distributor Road is a key part of our plans. More detail on this road is included in the following section.
- 5.55. The A47 is a priority. We are undertaking our own Route Based Strategy through our work with the A47 Alliance alongside work being done by the Highways Agency. Findings from the strategies will directly influence future government trunk-road spending programmes.
- 5.56. We are developing details of the required enhancements at locations where we already know that development is being held back by A47constraints, working particularly at Thickthorn and Longwater / Easton junctions.
- 5.57. Work will continue work to bring forward a Long Stratton bypass. Timing of delivery will be dependent on when the planned 1,800 houses come forward, and on securing the necessary funding, made up from the development in the village and the remainder from other pots.
- 5.58. The County Council will also continue to work on infrastructure requirements for the growth triangle, see below on the NDR.
- 5.59. Network management will continue to be important. We will carry out enforcement of waiting restrictions, tackle sites with patterns of road casualties, and maintain the network's efficiency by targeting measures at sites where there is persistent chronic congestion, particularly to overcome delays to buses.

5.60. The Northern Distributor Road and Postwick Hub

This road is key to delivering NATSIP. It will provide the key to unlocking many parts of our other plans, providing better transport links to a large area of north Norfolk including improving connection from the airport to the trunk road / European network (TEN-T) and connection to / from the Great Yarmouth Enterprise Zone which supports the offshore energy industry and supply chain, removing traffic from unsuitable roads in and around the north of Norwich, and providing essential links to new and existing housing and businesses including the airport. Without the NDR, we will not be able to carry out all of the NATSIP measures described.

5.61. Subject to a successful outcome from the Postwick Hub inquiry and a timely decision by the Secretary of State, construction on the Hub could start in spring 2014. Work on the NDR itself is programmed for a start in spring 2015, and opening in spring 2017, subject to the statutory process, see section 4.35.

5.62. Delivery over the next two years (April 2013-15)

- A47 Southern Bypass / Longwater junction short term improvement works
- Start of construction of Postwick Hub

5.63. **Delivery post 2015**

- Norwich Northern Distributor Road
- Major junction enhancements on A47 at Thickthorn and Longwater

- Long Stratton bypassDeveloper link-road in north east growth triangle.

Figure 5.3: NATSIP Phasing

								NDR op	en to tra	iffic						
	2010/ 11	2011/ 12	2012/ 13	2013/ 14	2014/ 15	2015/ 16	2016/ 17	2017/ 18	2018/ 19	2019/ 20	2020/ 21	2021/ 22	2022/ 23	2023/ 24	2024/ 25	2025/ 26
Bus Rapid Transit (BRT)																
Dereham Road																
Newmarket Road																
Rackheath																
Other BRT routes																
Bus Schemes																
Upgrade core bus routes																
Upgrade interchanges																
New bus services linking residential and employment areas																
Further develop multi-operator and multi-modal ticketing																
Feasibility and delivery of off-bus ticketing																
Review and introduce additional P&R services																
NDR																
Main scheme																
Associated works on surrounding roads to 'lock-in' benefits																
Postwick Hub and expand Postwick P&R																
Other Highway																
Southern Bypass junctions																
Completion of local development link road (Broadland)																
Norwich Research Park (NRP) transport infrastructure																
Long Stratton Bypass																
City Centre Works																
St Augustines Gyratory / Anglia Square																
Pedestrianisation schemes	_															
Bus-only roads (eg. St Stephens Street, Prince of Wales Road)																
Public realm works	_															
Consolidation of car parks																

								NDR op	en to tra	ffic						
	2010/ 11	2011/ 12	2012/ 13	2013/ 14	2014/ 15	2015/ 16	2016/ 17	2017/ 18	2018/ 19	2019/ 20	2020/ 21	2021/ 22	2022/ 23	2023/ 24	2024/ 25	2025/ 26
Safety																
20mph works in residential areas - Costessey																
20mph works in residential areas - general																
Traffic Management																
Traffic light priority and enhancement to traffic signals																
Variable messaging signing to aid driver and passenger information	i i															
Rail																
Award of new East Anglia franchise																
Rail service enhancements																
Possible new station construction																
Cycling																
Develop extended cycle map with user groups																
Additional cycle storage facilities																
Implement contra-flow cycle lanes																
Feasibility and delivery of a core cycle network																
Increased cycle priority at junctions																
Potential cycle hire scheme																
Walking																
New pedestrian crossings and refuges																
Increased pedestrian priority at junctions																
Smarter Travel Choices																
Develop journey planning tools																
Campaigns to raise awareness of sustainable modes																
Development of green travel plans with businesses																
Freight																
Review access restrictions in the city centre																
Work with partners to promote freight consolidation																

6. Monitoring

6.1. Air Quality

- 6.2. National guidance requires locations which have air quality problems to be working towards air quality objectives as a result of interventions. Overall this is yet to be achieved, but improvements have been made.
- 6.3. Results for the first full year in St Augustines Street with the gyratory system in operation (2011) showed that the air quality improved considerably, although there was a slight increase in 2012.

6.4. Figure 6.1: Annual Mean Concentrations at 50 St Augustine's Street (μg/m³)

Year	2006	2007	2008	2009	2010	2011	2012
Concentration	50	52.1	50.9	56.2	55.0	47.5	51.6

- 6.5. Grapes Hill monitoring has shown continued compliance with the objectives.
- 6.6. Monitoring has commenced on Chapelfield North.
- 6.7. Unfortunately, Castle Meadow shows a continuing exceedance of the annual NO2 average. It has remained at approximately the same level for 2010/11/12 despite interventions.
- 6.8. Norwich Central has been declared as an AQMA to incorporate all of the existing AQMAs back in November. An updated action plan from this declaration will follow.

6.9. **Ring Road Cordon Information**

6.10. The number of vehicles crossing the outer ring road has fallen by 6.2% since 2007. Over the same period the number of vehicles crossing the inner ring road has fallen by 7.6%.

6.11. Travel to Work Data - Census

- 6.12. The headline facts for working Norwich residents aged 16-74:
 - Almost 1 in 4 walks to work (23.8% up from 22.7% in 2001). This is the third highest proportion for any council area in England and Wales (behind the City of London and the Isles of Scilly)
 - 9% cycle to work (the 8th highest nationally and up from 8.8% in 2001)
 - 1 person in 3 either walks or cycles to work; the 5th highest nationally (behind the City of London, Isles of Scilly, Cambridge and Oxford)
 - More people travelled to work by car in 2011 than they did in 2001(50% in 2001 compared with 51.3% in 2011)
 - Working at home decreased from 6.7% in 2001 to 4.1% in 2011
 - Bus usage was down (from 8.4% to 8.1%)
 - Train usage was up (from 0.9% to 1.3%)
 - Fewer people travelled to work by motorcycle or moped (down from 1.5% in

2001 to 1.1% in 2011).

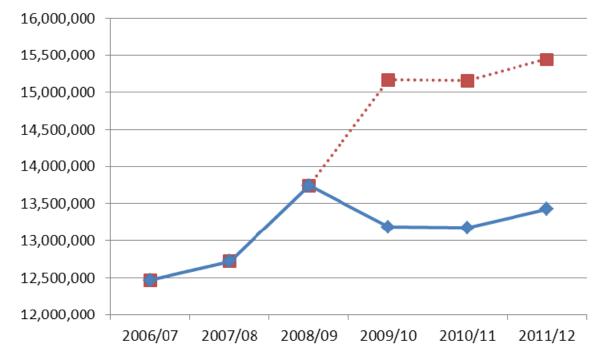
- 6.13. Results from both Broadland and South Norfolk are unsurprisingly somewhat different:
 - Around 1 in 10 people walk or cycle to work (10.3% Broadland, 10.0% South Norfolk)
 - Three quarters (75%) travel to work by car/van (70% as drivers, 5% as passengers).

6.14. Bus patronage data

6.15. Bus patronage has risen steadily since 2006/07. Figures do not include park and ride sites.

6.16. Figure 6.2: Bus patronage data

(Blue line actual – excludes one operator from 2008/09 while red line shows estimated figure assuming 15% market share for missing operator)



6.17. GNDP Annual Monitoring Report

6.18. The Annual Monitoring Report (AMR) provides a useful indication of how the GNDP area is performing against the objectives set out in the Joint Core Strategy. The AMR can be found at:

http://www.gndp.org.uk/our-work/joint-core-strategy/monitoring/

6.19. LTP3 SEA Monitoring Report

6.20. The third Local Transport Plan's Strategic Environmental Assessment Monitoring Report also contains indicators relating to transport improvements in the County. The latest report can be found at: www.norfolk.gov.uk/view/NCC122268

Appendix 1

Schemes delivered in the NATS area since 2008

Delivery 2008-09

District	Location/Description	Scheme Type	Complet ion Date
Road Cross	ing	•	
Norwich	Norwich - Bowthorpe Road (by Cadge Road) S106 Funded - Zebra Crossing	Other Unsignalled Crossing	May-08
Norwich	Valley Drive New Pedestrian refuge	Other Unsignalled Crossing	May-08
South Norfolk	Wymondham - Norwich Road - Toucan Crossing	Toucan or Puffin Crossing	Jun-08
Broadland	Hellesdon C261 Reepham Road (Middletons Lane) Puffin Crossing	Toucan or Puffin Crossing	Sep-08
Norwich	Norwich - Albion Way Pedestrian Crossing Improvements - Refuge	Other Unsignalled Crossing	Nov-08
Norwich	Aylsham Road - Drayton Road to Press Lane - Pedestrian Refuges	Other Unsignalled Crossing	Feb-09
Broadland	Drayton - Fakenham Road A1067 Pedestrian Refuge	Toucan or Puffin Crossing	Feb-09
Walking Sc			
Norwich	King Street - Cattlemarket Street Pedestrian Link	Other Walking Schemes	Jun-08
Norwich	Norwich - Exchange Street - Footway Widening (The lanes Spatial Metro Project)	New or Improved Footways	Jun-08
Norwich	Norwich - St Benedicts Experimental Part-time Pedestrianisation (Spatial Strategy)	Pedestrianisation	Jul-08
Norwich	Norwich - Spatial Strategy - St Georges	Other Walking Schemes	Oct-08
Broadland	Drayton - Costessey Lane (Brookland Nursing Home to Birbeck	New or Improved Footways	Oct-08
South Norfolk	Wymondham - Library Back Lane Walking and Cycling Improvements	New or Improved Footways	Oct-08
Norwich	Norwich - Little Bethel Street	Other Walking Schemes	Feb-09
Local Road			
Norwich	Norwich - Mile Cross Lane / Catton Grove Road ORR junction improvements	New Junction or Junction Improvements	Jun-08
South	Stoke Holy Cross - A140 / C192 -	New Junction or	Jul-08
Norfolk	Minor Widening at Junction	Junction Improvements	
Broadland	Taverham - Taverham Road/The Street/Sandy Lane Mini Roundabout	New Junction or Junction Improvements	Aug-08
Norwich	Norwich - Barrack Street - (S278) Access Improvements - Phase 1	New Junction or Junction Improvements	Nov-08

Norwich	Norwich - C850 Prince of Wales Road/C860 Rose Lane/Mountergate Traffic Signal Improvements	New Junction or Junction Improvements	Dec-08
South Norfolk	Swardeston - A140 Ipswich Road S278 - Dedicated Right Turn Lane	New Junction or Junction Improvements	Dec-08
South Norfolk	Tasburgh - A140 / Church Road - Junction Improvements	New Junction or Junction Improvements	Dec-08
Norwich	Norwich - Farmers Avenue/Castle Meadow Junction Signal Improvements	New Junction or Junction Improvements	Jan-09
Broadland	Gt & Lt Plumstead - Green Lane South (Section 106 funded) - Carriageway Widening Feasibility Study	Road Dualling or Widening	Feb-09
Norwich	City Centre Minor Works	Other Local Road Schemes	Mar-09
Safer and H	ealthier Journeys to School		
Countywide	Part-time Advisory School 20 (when lights show) Trial	Safe Routes to School	May-08
Norwich	Heartsease Estate - SHJ2S - Pedestrian Improvements	Safe Routes to School	Jul-08
Norwich	Tuckswood First School	Safe Routes to School	Sep-08
South Norfolk	Cringleford First & Middle School, Keswick Road / Safer & Healthier Journeys to School Traffic Management Improvements	Safe Routes to School	Oct-08
Norwich	Valley Primary School (Marlpit Estate) - Road Markings and associated TRO	Safe Routes to School	Nov-08
Norwich	Norwich - Angel Road Middle School - Pedestrian Improvements	Safe Routes to School	Nov-08
Norwich	Cavell First & Nursery School - SHJS - Access Improvements to Duckett Close	Safe Routes to School	Nov-08
Norwich	St Thomas Moore School (Jessop Road) - Verge Parking TRO & Management of school buses (signing and lining scheme, wooden bollards).	Safe Routes to School	Dec-08
Norwich	CNS (Eaton Road) - School Signs & Road Markings	Safe Routes to School	Dec-08
Norwich	Norwich - Mile Cross Primary School - SHJ2S A1024 Mile Cross Road/Kirkpatrick Road Crossing Improvements	Safe Routes to School	Feb-09
Norwich	Norwich - Lakenham Primary, Lionwood Primary, Mile Cross Primary & Bluebell Primary - School Zig-zag Markings	Safe Routes to School	Feb-09

Norwich	Norwich Area Independent Schools CIVITAS Project	Safe Routes to School	Mar-09
Norwich	Norwich - Thorpe Hamlet SHJ2S First / Middle School - Footpath through Lionwoods	Safe Routes to School	Mar-09
Local Safet	y Schemes		
Broadland	Aylsham to Norwich A140 Route Study LSS Lay-by Improvements and Lining & Signing	Other Local Safety Schemes	Jun-08
South	South Norfolk A140 - Norwich to Scole	Other Local Safety	Jul-08
Norfolk	Route Study LSS Lining and Signing	Schemes	
Norwich	Norwich - A147 Foundary Bridge / Riverside Road - Traffic Signal Modifications	Other Local Safety Schemes	Sep-08
Norwich	Norwich - Grapes Hill Roundabout - Visibility & Road Marking Improvements	Other Local Safety Schemes	Sep-08
Norwich	Riverside Road - Rosary Road to Foundary Bridge - Pedestrian Refuge & Lining Modifications	Other Local Safety Schemes	Sep-08
South Norfolk	Mulbarton B1113 Norwich Road - LSS Route Imps	Other Local Safety Schemes	Sep-08
Broadland	Rackheath - Sole & Heel Roundabout LSS - Surfacing, Signing & Lining	Other Local Safety Schemes	Dec-08
Broadland	Spixworth - Church Lane Bend	Other Local Safety Schemes	Mar-09
Broadland	Norwich to Smallburgh - A1151 - Local Safety Scheme Route Improvement to Lining and Signing	Other Local Safety Schemes	Mar-09
South Norfolk	Wymondham to Kimberley B1135 LSS Signing and Lining	Other Local Safety Schemes	Mar-09
South Norfolk	Trowse to Ditchingham - B1332 - Lining & Signing	Other Local Safety Schemes	Mar-09
Traffic Caln	ning and Traffic Management		
Broadland	Taverham - NW Sector Traffic Calming / 20mph Speed Limit	Urban 20mph zones	May-08
Norwich	Queens Road (Hall Road)	Signalling/Signal Upgrade	Jul-08
Norwich	St Crispin's Road (Oak Street)	Signalling/Signal Upgrade	Jul-08
Norwich	Barrack Street (Bargate Court)	Signalling/Signal Upgrade	Jul-08
Norwich	Sweetbriar Road/Blackberry Court	Signalling/Signal Upgrade	Jul-08
Norwich	Cattle Market Street (Castle Mall)	Signalling/Signal Upgrade	Jul-08
Norwich	Castle Meadow Low Emission Zone (LEZ)	Clear Zones/Low Emission Zones	Jul-08
Norwich	Unthank Road (Gloucester Street)	Signalling/Signal	Aug-08

		Upgrade	
Norwich	Norwich - Rosary Road Area - Road	Other Urban	Sep-08
	Safety / Speed Management	Traffic Calming	
Norwich	Silver Road (Marlborough Road)	Signalling/Signal Upgrade	Oct-08
Norwich	Mile Cross Lane / Vulcan Road South	Signalling/Signal Upgrade	Oct-08
Norwich	Plumstead Road (Knox Road)	Signalling/Signal Upgrade	Oct-08
Norwich	Norwich - Farmers Avenue/Castle Meadow/Red Lion Street - Traffic Signal Operational Improvements	Other Traffic Management	Dec-08
Norwich	Oak Street (Jenkins Lane)	Signalling/Signal Upgrade	Dec-08
Norwich	Mount Pleasant Area - Road Safety/Speed Management	Other Traffic Management	Mar-09
Norwich	Bowthorpe Road - Farrow Road to Dereham Road - Road Safety / Speed Management	Other Traffic Management	Mar-09
Norwich	Future Waiting Restrictions (2008/09)	other traffic Management	Mar-09
Other			
Countywide	Travel Plans - Workplace Initiatives etc	Other Schemes	Mar-09
Bus Infrastr			
Broadland	Thorpe Marriott Bus Stop Infrastructure Improvements	Improvements to Bus Stops	May-08
Countywide	Countywide Bus Stop Infrastructure Improvements (1)	Improvements to Bus Stops	Jun-08
Countywide	Traveline Journey Planning	other bus Infrastructure	Jun-08
Broadland	Sprowston Bus Stop Infrastructure Improvements	Improvements to Bus Stops	Jul-08
Broadland	Old Catton Bus Stop Infrastructure Improvements Service 16, 16A, 18A	Improvements to Bus Stops	Jul-08
Broadland	Spixworth Bus Stop Infrastructure Improvements	Improvements to Bus Stops	Jul-08
South Norfolk	Hethersett S278 Myrtle Road - Bus Stop Works	Improvements to Bus Stops	Jul-08
Countywide	Countywide Bus Stop Infrastructure Improvements (2)	Improvements to Bus Stops	Oct-08
Countywide	Countywide Bus Stop Infrastructure Improvements (3)	Improvements to Bus Stops	Oct-08
South Norfolk	Framingham Pigot to Loddon - A146 - Bus Stop Infrastructure Improvements	Improvements to Bus Stops	Oct-08
Countywide	Bus Infrastructure - Vehicle Improvements - Induction Loop Trial	other bus Infrastructure	Nov-08
Broadland	Postwick - Installation of new bus shelters at Broadland Business Park	other bus Infrastructure	Nov-08
Norwich	Norwich - Bus Infrastructure	Improvements to	Mar-09

	Improvements	Bus Stops	
Countywide	Installation of clearway markings at bus stops - North Area	Improvements to Bus Stops	Mar-09
Countywide	Installation of clearway markings at bus stops - South Area	Improvements to Bus Stops	Mar-09
Countywide	CO2 Reduction Measures - Alternative fuels / bus retrofit	Other Bus Infrastructure	Mar-09
Countywide	Countywide Bus Shelters	Improvements to Bus Stops	Mar-09
Countywide	Demand Responsive Transport - Door to Door Partnership Contributions	other bus Infrastructure	Mar-09
Norwich	Norwich Growth Point - Expressway Style Public Transport Infrastructure on B1108 and A1074	other bus Infrastructure	Mar-09
Countywide	Electronic Bus Service Registration	other bus Infrastructure	Mar-09
Bus Priority		T	
Norwich	Grapes Hill - Road Widening and New Left Turn Lane - Bus Improvements (Norwich Growth Point)	Bus Lanes	Mar-09
Public Trans	sport Interchange		
Norwich	Norwich - Installation of Cityspace Vision Software	New Dynamic Info System at Interchanges	Nov-08
Norwich	Norwich - Ticket Vending Machine Software Updates	New Dynamic Info System at Interchanges	Mar-09
Norwich	Norwich - Ticket Vending Machines - Language Display Improvements	New Dynamic Info System at Interchanges	Mar-09
Countywide	Great Yarmouth, Holt and UEA Touchscreen Journey Planning Kiosk	New Dynamic Info System at Interchanges	Mar-09
Countywide	Countywide - Server to Server Data Link for real time passenger Information	New Dynamic Info System at Interchanges	Mar-09
Countywide	Countywide TOC Works	New Dynamic Info System at Interchanges	Mar-09
Cycling			
Norwich	Norwich - Chapelfield S106 Cycling Project - Chapelfield Cycle Route Improvements - Phase 2	Cycle Tracks	Sep-08
South Norfolk	Long Stratton - Town Centre - Cycle Parking	New Cycle Parking Facilities	Jan-09
South Norfolk	Thickthorn Park & Ride Cycle Parking Facilities	New Cycle Parking Facilities	Feb-09
Broadland	Sprowston Park & Ride Cycle Parking Facilities	New Cycle Parking Facilities	Feb-09

Norwich	Bowthorpe Cycle Facilities Upgrade Works	Cycle Tracks	Mar-09				
South Norfolk	Wymondham London Road Shared Use Facility	Cycle Tracks	Mar-09				
	Park and Ride						
Broadland	Sprowston - Park & Ride - Drainage Improvements	Bus Related	Sep-08				
South Norfolk	Norwich - Park & Ride Sites - Installation of Static Advertising Panels	Bus Related	Nov-08				
South Norfolk	Costessey Park & Ride - Installation of CCTV	Bus Related	Mar-09				

Delivery 2009-10

District	Location/Description	Scheme Type	Completi on Date
Road Cross	ing		
Broadland	Taverham A1067 Fakenham Road (Kingswood Avenue) Toucan Crossing	Toucan or Puffin Crossing	Jun-09
Broadland	Thorpe End Plumstead Road Zebra Crossing Scheme	Other Unsignalled Crossing	Jun-09
Norwich	Norwich Barrett Street/Long John Hill Junction Pedestrian Crossing Facility	Other Unsignalled Crossing	Jul-09
Broadland	Sprowston C283 Salhouse Road (in the vicinity of Falcon Road East)	Toucan or Puffin Crossing	Aug-09
South Norfolk	Wymondham Zebra Imps	Other Unsignalled Crossing	Aug-09
Norwich	Norwich - Coleman Road Pedestrian Crossing Improvements	Toucan or Puffin Crossing	Sep-09
Norwich	Norwich - Unthank Road Pedestrian Crossing Improvements	Toucan or Puffin Crossing	Sep-09
Norwich	Norwich - Harvey Lane (nr Heartsease Rbt) - Lidl S278 - Puffin Crossing	Toucan or Puffin Crossing	Sep-09
Norwich	Norwich - Thorpe Rd/Harvey Lane	Other Unsignalled Crossing	Nov-09
Norwich	Norwich - Constitution Hill - Zebra Crossing	Other Unsignalled Crossing	Nov-09
Walking Sc	hemes		

Broadland	Blofield - C441 Brundall Road	New or Improved Footways	Jun-09
Norwich	Norwich - Old Barge Yard / St Annes Wharf Pedestrian Cycle Bridge (EEDA / S106 funded)	Other Walking Schemes	Aug-09
Broadland	Sprowston - Footpath Improvements near Tesco (S106)	New or Improved Footways	Mar-10
Norwich	Norwich - Leopold Road Footway	New or Improved Footways	Mar-10
Local Road	Schemes		
South Norfolk	Costessey A1074 Road Widening	Road Dualling or Widening	Apr-09
Broadland	Thorpe St Andrew - A1042 Yarmouth Road / Meridian Way Roundabout - Bus Gate Removal - Feasibility Study	New Junction or Junction Improvement s	May-09
Norwich	City Centre Minor Works	Other Local Road Scheme	Mar-10
Safer and H	ealthier Journeys to School		
Norwich	Norwich - Bowthorpe - SHJ2S - St Michaels / Chapel Break School - Walking and Cycling route improvements	Safe Route to School	Jun-09
South Norfolk	Little Melton First School - S&HJ2S - Mill Road Footway	Safe Route to School	Jul-09
South Norfolk	Wymondham - Hewitts Lane (Robert Kett Junior School) SHJ2S Waiting Restrictions	Safe Route to School	Aug-09
South Norfolk	Costessey St Augustine School	Safe Route to School	Aug-09
Norwich	Norwich - Thorpe House School - Pedestrian Phase at Harvey Lane Signals	Safe Route to School	Nov-09
South Norfolk	Cringleford - Newmarket Road - Zebra Crossing Improvements	Safe Route to School	Feb-10
Norwich	Norwich - Salhouse Road/Heartsease Lane - SHJ2S - Shared Use Facility	Safe Route to School	Mar-10
Local Safety			
Broadland	Norwich to North Walsham B1150 LSS Signing and Lining	Other Safety Schemes	Jun-09
Broadland	Norwich to Holt B1149 LSS Route Imps	Other Safety Schemes	Jun-09
Broadland	Norwich to Smallburgh - A1151 - Local Safety Scheme Route Improvement to Lining and Signing	Other Safety Schemes	Jul-09
Norwich	Norwich - Dereham Road / Waterworks Road junction LSS	Other Safety Schemes	Jul-09

Norwich	Earlham Road - Park Lane to Heigham Road LSS alignment and lining	Other Safety Schemes	Jul-09
South Norfolk	B1172 Thickthorn Roundabout to A11 Besthorpe - LSS - Route Improvements to Signing & Lining	Other Safety Schemes	Aug-09
South Norfolk	Trowse to Ditchingham - B1332 - Lining & Signing	Other Safety Schemes	Sep-09
Broadland	Drayton - School Road LSS Improvements to Surfacing	Other Safety Schemes	Dec-09
Norwich	Norwich - Plumstead Road LSS - build-outs / carriageway narrowing	Other Safety Schemes	Jan-10
Traffic Calm	ing and Traffic Management	·	
South Norfolk	HELLESDON DRAYTON HIGH ROAD / HELLESDON PARK ROAD	Signalling/Sig nal Upgrade	May-09
Norwich	Norwich - 20mph Speed Limit Pilot Project	Other Traffic Management	Jul-09
Broadland	Sprowston WROXHAM ROAD (RUSSELL AVENUE)	Signalling/Sig nal Upgrade	Jul-09
Broadland	Sprowston WROXHAM ROAD (COZENS HARDY ROAD)	Signalling/Sig nal Upgrade	Jul-09
Broadland	Wroxham Road (Merlin Avenue)	Signalling/Sig nal Upgrade	Jul-09
Norwich	Salhouse Road (Deloney Road)	Signalling/Sig nal Upgrade	Jul-09
Norwich	Barrett Road/Long John Hill	Signalling/Sig nal Upgrade	Jul-09
Norwich	Norwich - Silver Road Area - Road Safety / Speed Management	Other Urban Traffic Calming	Aug-09
Broadland	Taverham - Kingswood Avenue (Hinks Meadow) Traffic Calming	Other Urban Traffic Calming	Sep-09
Norwich	Mile End Road (Waldeck Road)	Signalling/Sig nal Upgrade	Sep-09
Norwich	Colman Road/Unthank Road	Signalling/Sig nal Upgrade	Nov-09
Norwich	Future Waiting Restrictions	Other Traffic Management	Mar-10
Norwich	Norwich - Ber Street / Thorn Lane / Brooke Place - Road Safety / Speed Management	Other Traffic Management	Mar-10
South Norfolk	Wymondham, Lime Tree Avenue	Other Urban Traffic Calming	Mar-10
Other			
Norwich	Norwich - Koblenz Avenue - Health & Safety Improvements	Other Schemes	Dec-09
Norwich	Norwich Car Club - Contribution	Other Schemes	Feb-10
Countywide	Travel Plans - Workplace Initiatives etc	Other	Mar-10

		Schemes	
Countywide	National Express Wi-fi Project - NCC contribution to Partnership scheme with EEDA/SCC/ECC/TOC	Other Schemes	Mar-10
Countywide	Bittern Line Carbon Neutral Stations Project (Partnership with One Railways & Network Rail who are providing £30k funding each)	Other Schemes	Mar-10
Bus Infrastru	ucture		
Countywide	Countywide Bus Stop Infrastructure Improvements (3)	Improvement s to Bus Stops	Apr-09
South Norfolk	South Area Clearway Markings	Improvement s to Bus Stops	Jun-09
Countywide	Countywide - market towns installation of information kiosks	Other Bus Infrastructure	Aug-09
Norwich	Norwich Growth Point - Expressway Style Public Transport Infrastructure on B1108 ans A1074	Improvement s to Bus Stops	Nov-09
South Norfolk	Costessey Bus Stop Imps	Improvement s to Bus Stops	Nov-09
Broadland	Countywide Bus Stop Infrastructure Improvements (North)	Improvement s to Bus Stops	Jan-10
South Norfolk	Norwich to Attleborough Bus Stops	Improvement s to Bus Stops	Jan-10
South Norfolk	South Area Bus Stops Infrastructure Improvements	Improvement s to Bus Stops	Feb-10
Countywide	Installation of clearway markings at bus stops - Norwich	Improvement s to Bus Stops	Mar-10
Countywide	CO2 Reduction Measures - Alternative fuels / bus retrofit	Improvement s to Bus Stops	Mar-10
Countywide	Countywide Bus Shelters	Improvement s to Bus Stops	Mar-10
Norwich	Norwich - Bus Infrastructure Improvements	Improvement s to Bus Stops	Mar-10
Public Trans	sport Interchange		
Norwich	Installation of Cityspace Vision Software	New Dynamic Info Systems at Interchanges	Aug-09
Norwich	Wymondham Railway station	Multi - Modal	Oct-09

		Interchange	
Countywide	Various Market Towns - Installation of Ticket Vending Machines in Bus Stations	New Dynamic Info Systems at Interchanges	Dec-09
Countywide	Countywide TOC Improvements		Feb-10
Cycling			
South Norfolk	Wymondham - Health Centre off London Road - DDBA S278	Cycle Tracks	Aug-09
South Norfolk	Wymondham - B1172 Norwich Road Shared Use Facility	Cycle Tracks	Oct-09
Norwich	Norwich City Centre Cycle Parking	New Cycle Parking Facilities	Mar-10
Norwich	Norwich - Bowthorpe, Toyle Road to Main Centre Cycle Link	Cycle Tracks	Mar-10
Park and Ric	le		
South Norfolk	Harford Park & Ride Site - CCTV Upgrades	Bus Related	Jan-10
Broadland	Sprowston Park & Ride Site - CCTV Upgrades	Bus Related	Jan-10
South Norfolk	Thickthorn Park & Ride Site - CCTV upgrades	Bus Related	Feb-10

Delivery 2010-11

District	Location/Description	Completion Date	
Road Cross	sing		
Norwich	Norwich - A140 Aylsham Road/Woodcock Road Traffic Signals pedestrian crossing facilities	Other Unsignalled Crossing	Dec-10
Norwich	Ketts Hill (west of Quebec Road) Pedestrian refuge	Other Unsignalled Crossing	Mar-11
Norwich	Norwich Rosary Road (by Chalk Hill Road) Zebra Crossing	Toucan or Puffin Crossing	Mar-11
Walking Sc	hemes		
Broadland	Salhouse - Station Road(between Railway Station and Footpath FP14) Phase 1	New or Improved Footway	Jul-10
Broadland	Near Tesco Store	New or Improved Footway	Jul-10
South Norfolk	Bixley - Arminghall Lane - Footway / Traffic Calming - part s106 funded	New or Improved Footway	Jul-10

Norwich	Norwich/Bowthorpe - Barnard Road Footway	New or Improved Footway	Oct-10
Norwich	Daniels Road (northern side) footway	New or Improved Footway	Dec-10
Local Road	Schemes		
South Norfolk	Costessey - Longwater Lane (Old Roundwell Pub Site)	Other Local Road Scheme	Oct-10
Norwich	City Centre Minor Works	Other Local Road Scheme	Mar-11
Safer and H	lealthier Journeys to School		
South Norfolk	Poringland - Framingham High School - SHJ2S - B1332 Norwich Rd Bus Stop Improvements	SHJ2S	May-10
Broadland	Lodge Lane Infants School - Rear pedestrian gate at back of school (access via Swansgate)	SHJ2S	Aug-10
South Norfolk	Newton Flotman Primary School - Phase 2 - Alan Avenue Access	SHJ2S	Aug-10
South Norfolk	Wymondham - Imps to FP28	SHJ2S	Aug-10
Broadland	Blofield Primary School North Street Footway widening	SHJ2S	Sep-10
Norwich	Norwich - Aylsham Road / Woodcock Road traffic signal upgrade	SHJ2S	Oct-10
Norwich	Norwich - Recreation Road Infant School - Earlham Road Pedestrian Crossing	SHJ2S	Oct-10
Norwich	Norwich/Bowthorpe - Cloverhill Infant School Traffic Calming	SHJ2S	Nov-10
Norwich	Norwich/Bowthorpe - Cloverhill Infant School Cyclepath	SHJ2S	Mar-11
Norwich	Norwich - Earlham Academy - shared use facility	SHJ2S	Mar-11
Norwich	Norwich - Colman Junior School - South Park Avenue crossing imps	SHJ2S	Mar-11
Local Safet	y Schemes		
Broadland	Drayton - School Road LSS	Other Safety Schemes	Apr-10
Broadland	Horsford B1149 Holly Lane Junction Improvements LSS	Other Safety Schemes	Apr-10
South Norfolk	Costessey Longwater Roundabout resurface	Other Safety Schemes	Jul-10
South Norfolk	Framlingham Pigot A146 LSS	Other Safety Schemes	Sep-10
South Norfolk	Cringleford - Newmarket Road / Roundhouse Way Rbt - LSS - Visibility & Lining Improvements	Other Safety Schemes	Sep-10
Broadland	Rackheath A1151 Muck Lane LSS	Other Safety	Jan-11

		Schemes						
Norwich	St Clements Hill - Wall Road Junction	Other Safety	Jan-11					
		Schemes						
Traffic Calming and Traffic Management								
Norwich	Norwich Plumstead Road (Britannia Road) - Traffic Signal Upgrade	Signalling/Signal Upgrade	Jul-10					
Norwich	St Stephens Road (Old N&N Hospital) - Traffic Signal Upgrade	Signalling/Signal Upgrade	Aug-10					
Norwich	Aylsham Road / Woodcock Road - Traffic Signal Upgrade	Signalling/Signal Upgrade	Oct-10					
Norwich	Norwich Growth Point Partnership: Anglia Square / St Augustine's / Duke Street Roundabout - Junction & Road Improvements, incorporating Air Quality Improvements	Clear Zones/Low Emission Zones	Nov-10					
Norwich	Magdalen Road / Magpie Road - Traffic Signal Upgrade	Signalling/Signal Upgrade	Jan-11					
Norwich	Aylsham Road - Losinga Cresent - Traffic Signal Upgrade	Signalling/Signal Upgrade	Feb-11					
Norwich	Aylsham Road (Junction Road) - Traffic Signal Upgrade	Signalling/Signal Upgrade	Feb-11					
Norwich	Chartwell Road (School Lane) - Traffic Signal Upgrade	Signalling/Signal Upgrade	Feb-11					
Norwich	Future Waiting Restrictions	Other Traffic Calming	Mar-11					
Norwich	Norwich - Silver Street Area - Permanent Signing for One-way System	Other Urban Traffic Calming	Mar-11					
South Norfolk	Costessey - West End & The Street - Traffic calming review Phase 2	Other Traffic Calming	Mar-11					
Other								
Countywide	Bittern Line Carbon Neutral Stations Project (Partnership with One Railways & Network Rail who are providing £30k funding each)	Other Scheme	May-10					
Bus Infrastr		Γ						
Countywide	Traveline Journey Planning	Improvements to Bus Stops	Jul-10					
Broadland	Norwich to Gt Yarmouth Bus Stop Imps	Improvements to Bus Stops	Nov-10					
South Norfolk	Norwich to Attleborough	Improvements to Bus Stops	Nov-10					
Norwich	Norwich - Bus Infrastructure Improvements	Improvements to Bus Stops	Dec-10					
South Norfolk	Norwich - Long Stratton - Diss Bus Stop Imps	Improvements to Bus Stops	Dec-10					
South Norfolk	Wymondham to Norwich Bus Stop Imps	Improvements to Bus Stops	Jan-11					
Countywide	Countywide Bus Shelters	Improvements to Bus Stops	Mar-11					
Countywide	Vehicle Improvements - Installation of	Other Bus	Mar-11					

	CCTV	Infrastructure	
Countywide	Electronic Bus Server Registration (EBSR)	tration (EBSR) Other Bus Infrastructure	
Bus Priority			
Norwich	Norwich Newmarket Road Bus Priority Scheme	Bus Lanes	Jun-10
Norwich	Selective Vehicle Detection / BUSNET	Other Bus Priority	Mar-11
Cycling			
Broadland	Old Catton - Catton Park - Additional Cycle Parking Facilities	New Cycle Parking Facilities	Apr-10
Norwich	Norwich - Earlham Green Lane & Bluebell Road Upgrade of existing facilities	Cycle Tracks	Apr-10
Norwich	Norwich City Centre Cycle Parking	New Cycle Parking Facilities	Mar-11
Norwich	NATS Norwich Yarmouth Road Connect 2 links facility to proposed Whitlingham Bridge	Other Cycle Scheme	Mar-11

Delivery 2011-12

District	Location/Description	Scheme Type	Completion Date
Walking Sch	nemes		
Countywide	Public Rights of Way in Towns and Villages	Other Walking scheme	Mar-12
Local Road	Schemes		
Norwich	NATS Norwich Newmarket Road / Eaton Road Signalised Junction Capacity Improvements	ad Signalised Junction Scheme	
Safer and H	ealthier Journeys to School		
Norwich City	Norwich - Newmarket Road / Eaton Road - additional Pedestrian Crossing Facilities	SHJ2S	Mar-12
Traffic Calm	ing and Traffic Management		
Norwich	Thorpe Road/carrow Road	Signalling/Signal Upgrading	Jun-11
Norwich	Mile Cross Lane (St Faiths Road) - Traffic Signal Upgrades	Signalling/Signal Upgrading	Jul-11
Norwich	Newmarket Road/Eaton Road - Traffic Signal Upgrades	Signalling/Signal Upgrading	Jan-12
Norwich	Minor Traffic Management Schemes - City	Other Traffic Management	Feb-12
Countywide	Introduction of Civil Parking	Other Traffic Management	Mar-12
Countywide	Minor Traffic Management schemes - County	Other Traffic Management	Mar-12
Norwich	Miscellaneous Waiting Restrictions	Other Traffic	Mar-12

		Management	
Norwich	Boundary Road/Drayton Road - Signalling/Sig Traffic Signal Upgrades Upgrading		Dec-12
Other			
Countywide	Car Clubs / CO2 Reduction Measures		Aug-11
Bus Infrastr	ucture		
Countywide	Demand Responsive Transport - Door to Door Partnership Contributions	Other Bus Infrastructure	May-11
South Norfolk	Norwich - Long Stratton - Diss bus stop Infrastructure Improvements	Improvements to Bus Stops	Jul-11
Countywide	County wide DDA Bus Stop Upgrades	Improvements to Bus Stops	Apr-12
Norwich	Norwich DDA Bus Stop Upgrades	Improvements to Bus Stops	Apr-12
Bus Priority			
Norwich	Selective Vehicle Detection / BUSNET	Bus Lanes	Sep-11
Norwich	Norwich Dereham Road Bus Priority Scheme	Bus Lanes	Mar-12
Public Trans	sport Interchange		
Countywide	Market Town Public Transport Interchange Improvements	Multi-modal Interchange	Mar-12
Cycling	· · · · · · · · · · · · · · · · · · ·		
Norwich	Norwich - Airport to City Centre Route - (City Section 106 funded) Duke Street	Other Cycling Schemes	Mar-12

Delivery 2012/13

District	Location/Description	Completion Date			
Road Cross	ing				
Broadland	Rackheath Salhouse Road Ped Crossing	Other Unsignalled Crossings	18/05/2012		
Walking Scl	nemes				
Local Road	Schemes				
Broadland	Drayton Fakenham Rd, S278 Tesco	Other Local Road Schemes	Nov-2012		
South Norfolk	Keswick - A140 Ipswich Road / B1113 Main Road(Section 106 funded) - Junction Improvements D&C upgrades to traffic signals	New Junction or Junction Improvements	Sep-2012		
SHJ2S					
Local Safety	y Schemes				

Countywide	Various Locations - Parish Partners In	Other Safety	28/06/12			
	Safety - VAS	Schemes				
Norwich	Norwich - A1056 Ipswich Road	Other Safety	02/11/2012			
	(adjacent to City College) LSS	Schemes				
Norwich	Norwich A140 Mile End Road/Unthank	Other Safety	15/5/12			
	Road LSS	Schemes				
Traffic Calm	ning and Traffic Management					
Other						
Bus Infrastr	ucture					
Bus Priority	Bus Priority					
Public Trans	sport Interchange					
Cycling						
Park and Ri	de					

Appendix 2

Agreed Capital Programme (NATS area) 20013/14 & 2014/15

Note: The following table shows the capital programme presented to County Council Members of the Environment Transport and Development Overview and Scrutiny Panel of 16 January 2013, and agreed by the County Council's Cabinet on 4 March 2013 (subject to the amendments described below). Although this is the agreed capital programme and the information presented was current at the time, there will have been subsequent changes due to, amongst other things, the scope / cost of the schemes changing as a result of detailed design or consultation, or schemes slipping – or being brought forward – in the programme due to factors emerging during the detailed design / delivery stages of the programme's implementation.

The amendments agreed by Cabinet related to an additional £8m in one-off funding to support Norfolk's most vulnerable people, whilst investing in key projects that are priorities in local communities. From this £8m it was agreed to allocate £2m to support highways, divided equally between the following areas:

- An additional £1m for delivering local highway improvements in partnership with Town and Parish Councils
- An additional £1m for other highway improvements that support communities and businesses

These changes are not shown in the table below.

Location / Description	201	3/14	2014	4/15	Comments
	LTP funding	Other funding	LTP funding	Other funding	
Norwich Northern Distributor Road and Postwick Hub (Dft and NCC Corporate funding)	0	12m	0	27.5m	2013/14 funding comprises : £10m Postwick Hub CIF + £2.02m NCC corporate funding; 2014/15 funding comprises £9.44m DfT funding + £9m Postwick Hub CIF funding + £9.1m NCC corporate funding
NDR - feasibility studies for associated, essential schemes	0	0	0	100k	
Gt Yarmouth Third River Crossing	0	175	0	0	Final property purchases from blight
Public transport schemes	•				
Norwich DDA Bus stop upgrade	10	0	10	0	
County- DDA Bus stop upgrades	60	0	60	0	
Norwich- • Removal of general traffic from St Stephens Street and consideration of removal of general traffic from Surrey Street ("Better Bus Area" funded	0	200	0		
Norwich- New up-hill bus lane on Grapes Hill with retention of existing highway traffic lanes ("Better Bus Area" funded)	0	760	0	0	This project aims to cut bus journey times, improve reliability, with better access for taxis/bicycles in to the city.
Norwich- Highway Signage ("Better Bus Area" funded)	0	65	0	0	
County – installation of electronic real time signage	12	0	0	0	
County strategic traffic light priority	0	0	10	0	10-15 sites across SCOOT

Location / Description	201	2013/14 2014/		4/15	Comments
	LTP funding	Other funding	LTP funding	Other funding	
					Norwich, King's Lynn & Gt Yarmouth - location being supplied by bus operators
County drt	0	90	0	90	To be progressed via developer contributions secured where DRT may be developed.
County bus shelter grants	20	20	20	20	
County – temporary bus stop infrastructure package (to be held at local depots)	5	0	5	0	Provides assistance to customers /contractor allowing better provision during disruption
County – advertising within bus stations outside Norwich	25	0	25	0	
County- Provide information boards at P&R sites, hire out the space to businesses for advertising	15	0	0	0	
County- Consider advertising space on moving gates at bus station. This would cover maintenance costs	3	0	0	0	
County- Consider alternative ways of meeting DDA targets - by looking at different ways of providing bus boarder points - plastics etc	15	0	0	0	
County- Allow businesses to operate out of P&R buildings	5	0	0	0	
County- Footways which would allow a route to school to be declared safe to save revenue (about 150 sites)	84	0	300	0	

Location / Description	2013/14		2014/15		Comments
	LTP funding	Other funding	LTP funding	Other funding	
County- Park & Ride lighting- replacement of photo electric cells	10	0	0	0	
County- Install Solar cells on bus shelters. Electricity genertaed to light shelter, sell excess back to national grid	15	0	15	0	
Norwich/NATS- Bus Rapid Transit (BRT) Stops (3) - Newmarket Road NATS IP- S106 funded	0	100	0	200	Provisional S1906 allocation to implement improvements reultaing from placemaking strategy
Norwich/NATS- Bus Rapid Transit (BRT) Stops (2) - Postwick NATS IP- S 106 Funded	0	200	0	100	As above
Pedestrian and cyclist improvements					
Rackheath - Eco town to Sprowston - Cycle Link (Other funding from Broadland DC)	100	900	0	0	Other funding from Broadland DC
Norwich- NATS IP – Cycle network implementation	0	0	90	0	
Norwich- Cycle Signing ("orange" route)	30	0	0	0	
Norwich- Palace Street cycle lane	10	0	0	0	
Norwich- Thorpe Road, Magdalen Street, Mile Cross Lane contra flow cycle schemes Design	35	0	0	0	
Wymondham- Harts farm cycle link - partnership with SUSTRANS	10	0	75	75	
Future Cycling Schemes	0	0	0	0	
Public Rights of Way in Towns & Villages - Urban Path Improvements	20	0	20	0	
Hethersett - Henstead Road - Footway (links to	0	0	10	0	

Location / Description	2013/14		2014/15		Comments
	LTP funding	Other funding	LTP funding	Other funding	
potential development					
Norwich- NATS IP- future walking schemes	0	0	25	0	
Future Walking Schemes	0	0	0	0	
Delivering local highway improvements in partnership with Town and Parish Councils	100	100	100	100	Initiated in 2012/13 funding 32 small schemes
Area offices establishment charge	100	0	0	0	Required for Initiatives Pot (capital saving for joint traffic signal office). Withdrawn from 2014 onwards under new contract
Norwich-NATS IP- future road crossings	0	0	25	0	
Norwich - Bluebell Road by North Park Avenue - Crossing Improvements	60	0	0	0	
Norwich- Hall Road south of Queens Road	40	0	0	0	
Traffic management, road improvements & safet	ty schemes	-			
A47 Southern Bypass / Longwater junction Short Term improvement works (S106 Funded	0	100	0	0	
NATS IP Schemes - future design & implementation of schemes	50	0	155	0	
Norwich- NATS IP- Chapelfield North Public Transport Improvements & Westlegate Closure (GNDP/S106/City Council funded	50	929	0	0	
NRP Project 26 Colney S278 Highway Infrastructure	0	900	0	0	S106 funds to support widening of the B1108 between Hethersett Lane and the A47, which will support ongoing

Location / Description	2013/14		2014/15		Comments
	LTP funding	Other funding	LTP funding	Other funding	
					development of NRP and the local economy
Norwich - Future Waiting Restrictions / Minor Traffic Management schemes	10	0	10	0	
Air Quality Improvement Schemes	0	0	0	0	
Unallocated Traffic Management funding	20	0	20	0	
Minor Traffic Management Schemes-county	115	0	115	0	
Safety Partnership Schemes / contribution to maintenance schemes	50	0	50	0	
Local safety schemes Feasibility / Preliminary Design	0	25	0	25	
Norwich: Bowthorpe Roundabout -local safety scheme (jointly funded from DfT cycle Bidif successful	12.5	12.5	0	0	
Norwich: A1067 Drayton Road St Martin's road mini-r'about -local safety scheme jointly funded from DfT cycle fund if bid succesful)	35	35	0	0	
Norwich- A1067 Drayton Road Whiffler Road - local safety scheme (jointly funded from DfT cycle fund if bid successful	10	10	0	0	
Norwich: Constitution Hill/Wall Rd mini roundabout- -local safety scheme (jointly funded from DfT cycle fund if bid successful	20	20	0	0	
Norwich - Avenues/George Borrow Road -local safety scheme (jointly funded from DfT cycle fund if bid succesful)	7.5	7.5	0	0	

Location / Description	2013/14		2014/15		Comments
	LTP	Other	LTP	Other	
	funding	funding	funding	funding	
Unallocated Local Safety Schemes	116	0	225	0	To be allocated to low cost
					Safety schemes with high rates of return identified through the
					year
Other Schemes, Future Fees & Carry Over Costs		•			
LTP support to Car Clubs / CO2 reduction measures	40	0	40	0	
Fees for future schemes (studies/preliminary	35	0	35	0	Assume this would fund 8 new
Design	55	0	55	0	feasibility studies; reduced in line with programme
Pre-feasibility work	0	50	0	50	
Retention / Land costs on completed schemes	40	0	40	0	

Proposal for dissolving the

Greater Norwich Development Partnership

Tim Horspole, Director of Growth and Localism South Norfolk Council

Summary

This report proposes dissolving the Greater Norwich Development Partnership and recommends a course of action to establish a Greater Norwich Growth Board

Recommendation/ Action required

The Board is asked to:

- 1. Recommend to the constituent partners that the Greater Norwich Development Partnership is dissolved.
- 2. Recommend to the constituent partners that work progresses to establish a Greater Norwich Growth Board.

1. Background

- 1.1. The Greater Norwich Development Partnership (GNDP) was established in 2006 to manage the challenging growth programme for the Greater Norwich area, including managing a capital programme of green infrastructure, transport and public realm projects and preparing a Joint Core Strategy for Broadland, Norwich and South Norfolk and Community Infrastructure Levy Charging Schedules for the area.
- 1.2. The Partnership Board comprises three members from Broadland District Council, Norwich City Council, South Norfolk Council and Norfolk County Council, one member from the Broads Authority plus representatives from New Anglia Local Enterprise Partnership and the Homes and Communities Agency.

2. Dissolving the Partnership

- 2.1. As the growth programme for Greater Norwich moves from strategy development to delivery, it is proposed that, having successfully delivered the GNDP programme, the GNDP and its Board is dissolved from 19 September 2013 (the next meeting date for the GNDP Board).
- 2.2. The Board has not met since December 2012. GNDP projects, namely the Joint Core Strategy and the Community Infrastructure Levy have reported directly to each of the partner authorities' cabinet and council meetings, as per the statutory requirements of those processes (the Joint Core Strategy processes are expected to continue to autumn/ winter this year).

3. Greater Norwich Growth Board – establishing a board

- 3.1. As members are aware, a draft governance structure is being worked up to manage the Greater Norwich City Deal, should the City Deal be successful. The draft structure and outline responsibilities is attached at appendix one.
- 3.2. The Councils and the LEP will agree a business plan that the Growth Board will deliver. The Terms of Reference assume that each LA and LEP representative will have delegated authority to make decisions about delivery of the business

plan. This is different to how the GNDP operates, in that members do not currently have delegated powers and decisions are made by the individual authorities.

- 3.3. It is proposed that a Greater Norwich Growth Board is established. The proposed role of the Board (as in the draft Terms of Reference which are attached at appendix two) is:
 - The Board will provide strategic direction, monitoring and coordination of both the city deal and wider growth programme for the Greater Norwich area. It will have representation on, and links with, the Growth Hub Operational Board and the Employment and Skills Strategy Board
 - Implement an agreed annual programme of delivery (business plan) submitted by the partners
 - Monitor progress of delivery and spend including reviewing the programme risks and its risk mitigation measures
 - Secure the co-operation of the parties
 - Identifying, lobbying for, securing and coordinating funds
- 3.4. At this stage the terms of reference do not refer to any role for the Greater Norwich Growth Board in relation to formulation of future planning documents or the discharge tor the duty to co-operate on planning matters. Such arrangements will need to be formulated in due course and may involve the Growth Board but will depend on the nature and timing of any review(s) to the Local Plan that has yet to be determined. In the meantime it should be noted that the local planning authorities will to continue to work together to produce an Annual Monitoring Report across the area.
- 3.5. Meetings of the Board will be held in public.
- 3.6. Suggested membership (with the ability for a substitute) is:
 - Leader of Broadland District Council
 - Leader of Norwich City Council
 - Leader of South Norfolk Council
 - Leader of Norfolk County Council

Member of the New Anglia Local Enterprise Partnership

- 3.7. In addition there is scope to add other partners to the Board and consideration needs to be given to other members and the role of the private sector at the first meeting of the Growth Board.
- 3.8. The board will be serviced by the Greater Norwich Development Partnership Implementation Team (which will become known as the Greater Norwich Growth Team), until such a date as the support structures for the Greater Norwich Area Board are agreed.

4. Timeline

4.1. Reports recommending the establishment of the Growth Board

8 October – Broadland District Council Cabinet

9 October – Norwich City Council Cabinet

28 October - South Norfolk Council Cabinet

7 October – Norfolk County Council

December 2013 – First meeting of the Greater Norwich Growth Board

5. Resource Implications

5.1. Finance:

5.2. **Staff:** There are no immediate staff implications but there will be future issues relating to servicing the Greater Norwich Growth Board and managing the delivery programme. The Board will be serviced by the Greater Norwich Development Partnership Implementation Team until such a date as the support structures for the Greater Norwich Area Board are agreed.

6. Other Implications

- 6.1. **Legal Implications:** At this stage there are no known legal implications but new governance arrangements will have a legal impact and these will be reported to future meetings of the Growth Board and the constituent partners at a future date.
- 6.2. Human Rights: None at this stage
- 6.3. Equality Impact Assessment (EqIA): is not required at this stage
- 6.4. **Communications:** It is recommended that the Greater Norwich authorities communications officers draw up a communications plan outlining the communications activities required to dissolve the Partnership, including archiving the Partnership website, www.gndp.org.uk.
- 6.5. Health and safety implications: None at this stage
- 6.6. **Any other implications:** Officers have considered all the implications which members should be aware of. Apart from those listed in the report (above), there are no other implications to take into account.

7. Section 17 – Crime and Disorder Act

7.1. There are no immediate implications

8. Risk Implications/Assessment

8.1. There are no immediate implications.

Recommendation/ Action required


The Board is asked to:

- 1. Recommend to the constituent partners that the Greater Norwich Development Partnership is dissolved.
- 2. Recommend to the constituent partners that work progresses to establish a Greater Norwich Growth Board.

Appendix one

DRAFT

Greater Norwich Growth Board Governance



Commission programmes where market failure is identified

DRAFT H 19 May 2013

Appendix 2

DRAFT

Broadland District Council and Norwich City Council and South Norfolk Council and Norfolk County Council and New Anglia Local Enterprise Partnership

Joint Working Agreement For the Creation of a Greater Norwich Growth Board THIS AGREEMENT is made the

day of

2013

BETWEEN

BROADLAND DISTRICT COUNCIL

AND

NORWICH CITY COUNCIL

AND

SOUTH NORFOK COUNCIL

AND

NORFOLK COUNTY COUNCIL

THE NEW ANGLIA LOCAL ENTERPRISE PARTNERSHIP ("LEP")

WHEREAS

- 1. Broadland District Council, Norwich City Council, South Norfolk Council and Norfolk County Council are the Local Authorities for the Greater Norwich area.
- 2. New Anglia LEP is the Local Enterprise Partnership for Norfolk and Suffolk and is committed to encouraging sustainable economic growth and the creation of substantial numbers of new private sector jobs.

- 3. The parties have agreed to work together to establish a Greater Norwich Growth Board overseeing the delivery of the Greater Norwich Growth Programme.
- 4. The parties intend that such arrangements for the Greater Norwich Growth Board shall be an effective mechanism for joint decision on the Greater Norwich Growth Programme.

IT IS HEREBY agreed as follows:-

1 Interpretation

1.1 In this Agreement unless the context otherwise requires the following expressions have the following meanings:-

"**The Agreement**" means this Agreement comprising the terms and conditions together with the Schedules hereto.

"**The Accountable Body**" means such of the parties as is at any time taking on the responsibilities set out in clause 7.

"The Commencement Date" means the date on which this Agreement is executed by the parties.

"**The Constitution**" means the constitution of the Greater Norwich Growth Board as set out in Schedule A to this Agreement.

"The GNGB Board" or "Board" means the representatives of the parties appointed to the Board.

"**Programme**" means the programme of delivery developed by the GNGB in accordance with this Agreement as approved annually by Broadland District Council, Norwich City Council, South Norfolk Council, Norfolk Council and New Anglia LEP.

1.2 Reference to any statute or statutory provision includes a reference to that statute or statutory provision as from time to time amended

extended or re-enacted.

- 1.3 Words importing the singular include the plural words importing any gender include every gender, the words importing persons include bodies corporate and unincorporated; and (in each case) vice versa.
- 1.4 Reference to Clauses and Schedules are references to clauses and schedules of this Agreement and any reference to a sub provision is unless otherwise stated a reference to a sub provision of the provision in which the reference appears.
- 1.5 The Clause and paragraph headings and titles appearing in this Agreement are for reference only and shall not affect its construction or interpretation.

2 Term

This Agreement shall come into effect on the Commencement Date and shall continue in force in respect of the parties until such time as the parties so agree, unless this Agreement is terminated earlier in accordance with its terms.

3 General Principles

- 3.1 This Agreement has been entered into by the parties to establish a Greater Norwich Growth Board comprising representatives of each of the parties.
- 3.2 The parties will work together in good faith and in an open, co-operative and collaborative manner for the duration of this Agreement. The parties' members and officers will work together in the spirit of mutual trust in order to endeavour to procure the successful implementation of the GNPB.
- 3.3 Board meetings will be held in public providing an open forum for debate and decision.
- 3.4 The Scrutiny Committees of Broadland District Council, Norwich City Council, South Norfolk Council and Norfolk County Council can scrutinise the arrangements under this Agreement.
- 3.5 All Board papers, technical reports which support decision making and scheme business cases will be made publicly available, including publication on a suitable website.
- 3.6 Clear policies on conflict of interest and hospitality will be adopted by the Board.

- 3.7 The parties and the Board shall comply with The Code of Recommended Practice for Local Authorities on Data Transparency.
- 3.8 Costs associated with the Board, (including all administrative and secretarial support) and any costs incurred by any member of the Board on behalf of the Board (having been approved beforehand by the Board), shall be shared equally between the parties.

4 Status of this Agreement

4.1 The parties agree that this Agreement shall take the form of a legally binding contractual relationship and shall from the Commencement Date be construed accordingly.

5 Greater Norwich Growth Board - Representation

- 5.1 The parties agree to constitute the Board to discharge its functions on the terms set out in the Constitution.
- 5.2 In appointing a representative to the Board, Broadland District Council, Norwich City Council, South Norfolk Council and Norfolk County Council will, unless there are overriding reasons to the contrary, appoint as their representatives, a members of the cabinet of each Authority. The LEP shall appoint, so far as possible, a business representative who is not an elected representative of a local authority.
- 5.3 Insofar as any representative requires authority from his/her appointing body to attend and take part in the meetings of the Board and in any making decisions required of the Board (falling within the provisions of clause 5 hereof), each party hereby confirms that it has delegated all such powers to its representative or otherwise authorised such action.
- 5.4 The parties agree to keep the membership of the Board under review and to consider from time to time the addition of other bodies or organisations who may contribute to the achievement of the aims and objectives of the Board. Any changes to the membership or constitution shall only be by agreement of all the parties.

6 Functions of the Greater Norwich Growth Board

- 6.1 The functions of the Greater Norwich Growth Board include the following:
 - The Board will provide strategic direction, monitoring and coordination of both the city deal and wider growth programme for the Greater Norwich area. It will have representation on, and links with, the Growth Hub Operational Board and the Employment and Skills Strategy Board

- Implement an agreed annual programme of delivery (business plan) submitted by the partners
- Monitor progress of delivery and spend including reviewing the programme risks and its risk mitigation measures
- Secure the co-operation of the parties
- Identifying, lobbying for, securing and coordinating funds

7 Programme of delivery

- 7.1 Broadland District Council, Norwich City Council, South Norfolk Council and Norfolk County Council shall develop and approve a Programme of Delivery.
- 7.2 The Councils will approve the Programme of Delivery at least annually. The Priority Programme shall be published on a suitable website.

IN WITNESS hereof the parties hereto have executed this Agreement as a Deed the day and year first written

The Common Seal of Broadland)District Council was affixed hereto)in the presence of the undersigned)authorised signatory)

Authorised Signatory

- The Common Seal of Norwich)
- City Council was affixed hereto)
- in the presence of the undersigned)
- authorised signatory)

Authorised Signatory

The Common Seal of South Norfolk)
Council was affixed hereto in the)
presence of the undersigned)
authorised signatory)

Authorised Signatory

The Common Seal of Norfolk)
County Council was affixed hereto)
in the presence of the undersigned)
authorised signatory)

Authorised Signatory

Signed as a Deed by the Local)
Enterprise Partnership)

Director

Director/Secretary

Schedule A

Greater Norwich Growth Board

Constitution

This Constitution has been approved by Broadland District Council, Norwich City Council, South Norfolk Council, Norfolk County Council, and the Local Enterprise Growth ("the parties") as the Constitution of the Greater Norwich Growth Board.

1 Establishment of the Greater Norwich Growth Board

1.1 The Board shall discharge the functions of the Greater Norwich Growth Board in the manner set out in this Constitution.

2 Objectives

2.1 The functions and objectives of the Greater Norwich Growth Board are as set out in paragraph 6 of this Agreement.

3 Membership and Appointment of the Board of the Greater Norwich Growth Board

- 3.1 The Board shall comprise 5 members, one being appointed by each of the parties. In appointing representatives to the Board, Broadland District Council, Norwich City Council, South Norfolk Council and Norfolk County Council will, unless there are overriding reasons to the contrary, appoint as its representative a member of the cabinet Authority. The LEP shall appoint, so far as possible, a business representative who is not an elected representative of a local authority.
- 3.2 All appointments to membership of the Board shall be made by notification in writing from the Chief Executive of the appointing Party.
- 3.3 Each Party may appoint an alternate (or substitute) member of the Board.
- 3.4 Membership of the Board shall determine in the event that the member ceases to be a member of his Authority.

4 Chair and Vice-Chair of the Board

4.1 At the first meeting of the Board and thereafter at its annual meeting the Board shall elect a Chair and Vice Chair from among its members

on a rotating basis.

- 4.2 The Chair and Vice Chair should not be from the same appointing body and will serve for a 12 month period or when
 - 4.2.1 A new Chair is elected in accordance with Paragraph 4.1 above,
 - 4.2.2 He/she/they ceases to be a member of the Board, or
 - 4.2.3 He/she/they resigns from the office of Chair or Vice-Chair.
- 4.3 Where a casual vacancy arises in the office of Chair or Vice-Chair of the Board, the Board shall at its next meeting elect a Chair.
- 4.4 Where, at any meeting or part of a meeting of the Board, both the Chair and Vice Chair are absent or unable to act as Chair the Board shall elect one of the local authority members to preside for the balance of that meeting.

5 Secretary to the Board

- 5.1 The Secretary shall support the Board.
- 5.2 The Secretary shall be an officer the appointing body of the Chair by the Board for this purpose.
- 5.3 The functions of the Secretary shall be -
 - To maintain a record of membership of the Board.
 - To maintain the Forward Plan.
 - To summon meetings of the Board in accordance with paragraph 6 below.
 - To prepare and send out the agenda for meetings of the Board in consultation with the Chair and the Vice-Chair.
 - To keep a record of the proceedings of the Board.
 - To take such administrative action as may be necessary to give effect to decisions of the Board.
 - Such other functions as may be determined by the Board.
 - Maintain a register of Board member interests.

6 Convening Meetings of the Board

- 6.1 Meetings of the Board shall be held at such times, dates and places as may be notified to the members by the Secretary being such time, place and location as -
 - 6.1.1 the Board shall from time to time resolve

- 6.1.2 the Chair of the Board or if he/she is unable to act, the Vice-Chair, shall notify to the Secretary, or
- 6.1.3 the Secretary in consultation where practicable with the Chair and Vice Chair shall determine in response to receipt of a request in writing addressed the Secretary -
 - from and signed by any member of the Board, or
 - from the Chief Executive of any of the parties

which request sets out an urgent item of business within the functions of the Board.

- 6.1.4 the Secretary shall settle the agenda for any meeting of the Board after consulting, where practicable The Chair.
- 6.1.5 The Board shall meet quarterly.

7 Procedure at Meetings of the Board

- 7.1 The Board shall, unless the member presiding at a meeting determines otherwise, conduct its business in accordance with the Rules of the Council in whose premises the meeting is held except insofar as may be specified to the contrary in this Constitution.
- 7.2 A meeting of the Board shall be inquorate and shall not be able to discharge any business unless there are present all three members of the Board.
- 7.3 Decisions of the Board shall be unanimous.
- 7.4 The Board shall comply with The Code of Recommended Practice for Local Authorities on Data Transparency.
- 7.5 Board decisions shall be reported to each member body as soon as possible, and in any event within 5 working days. Each such body shall notify the Secretary within 5 working days if they object to the decision, (giving full reasons) in which event the decision shall be referred back to the Board.

8 Attendance at Board Meetings

8.1 Notwithstanding that a meeting or part of a meeting of the Board may not be open to the Press and public, the officers specified in Paragraph 8.2 below of each appointing Party shall be entitled, in person or by another officer nominated by that officer, to attend all, and all parts, of such meetings, unless the particular officer has a conflict of interest as a result of a personal interest in the matter under consideration.

- 8.2 The following are the officers who shall have a right of attendance in accordance with clause 8.1.
 - the Chief Executive of any of the parties.
 - the Chief Finance Officer of the parties
 - the Monitoring Officer of the parties
 - the officers of each party required to advise the board on specific matters included on the agenda Party

9 Overview and Scrutiny

9.1 Where an Overview and Scrutiny Committee of any local authority party considers calling in or conducting a review of a decision by or on behalf of the Board, consideration shall be given to inviting the appropriate Overview and Scrutiny Committee of the other Party/Parties to share in such call-in or review.

10 Register of Interests and Conflict of Interest

10.1 The Secretary shall maintain a register, available for public inspection, containing a record of the relevant interests of each of the members of the Board. In determining whether an interest should be declared and recorded the principles set out in the *[Local Government Code of Conduct]* shall apply.

11 Amendment of this Constitution

This Constitution can only be amended by agreement of all the parties.