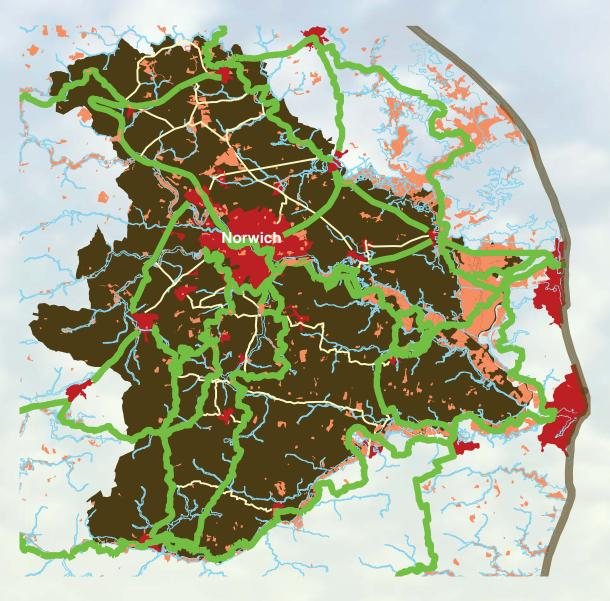


Greater Norwich Development Partnership

GREEN INFRASTRUCTURE STRATEGY

A proposed vision for connecting people places and nature



Annexes and Appendices
November 2007

CHRIS BLANDFORD ASSOCIATES

Greater Norwich Development Partnership

GREEN INFRASTRUCTURE STRATEGY

A proposed vision for connecting people, places and nature

Approved By: Dominic Watkins

Signed: Dwath

Position: Director

Date: 6th November 2007

Annexes and Appendices

CHRIS BLANDFORD ASSOCIATES

CONTENTS

ANNEX A - FIGURES

Existing Baseline Figures:

1.1	The Green Infrastructure Strategy Area
4.1	Countryside Character
4.2	Settlement Pattern & Woodland
4.3	Norwich Urban Area Character - Settlement Evolution, Street Pattern & Woodland
4.4	Norwich Urban Area Character - Visual Connectivity & Landmarks
4.5	Norwich Urban Area Character – Urban Rural Interface
4.6	Norwich Urban Area Character - Movement, Nodes & Gateways
4.7	Landform
4.8	Hydrology and Flood Risk
4.9	Designated Nature Conservation Sites
4.10	Biodiversity Assessment: Woodland Habitats
4.11	Biodiversity Assessment: Wetland/Open Water Habitats
4.12	Biodiversity Assessment: Grassland Habitats
4.13	Biodiversity Assessment: Heathland Habitats
4.14	Cultural Heritage
4.15	Strategic Open Space
4.16	Leisure, Recreation and Tourism Destinations
4.17	Access and Movement : Greater Norwich Area
4.18	Access and Movement : Norwich Urban Area
4.19	Transportation/Service Infrastructure and Connections

Proposals Figures:

8.1

5.1	The Proposed Ecological Network : Greater Norwich Area
5.2	The Proposed Ecological Network: Norwich Urban Area and Fringes
6.1	The Proposed Sustainable Movement Network: Greater Norwich Area
6.2	The Proposed Sustainable Movement Network: Norwich Urban Area and Fringes

7.1 The Proposed Green Infrastructure Network for the Greater Norwich Area

8.2 Potential Green Infrastructure Projects

ANNEX B - GLOSSARY

ANNEX C - SCHEDULE OF POTENTIAL GREEN INFRASTRUCTURE PROJECTS

APPENDIX 1 – ANALYSIS OF KEY ISSUES AND OPPORTUNITIES

Existing Strategic Green Infrastructure Initiatives

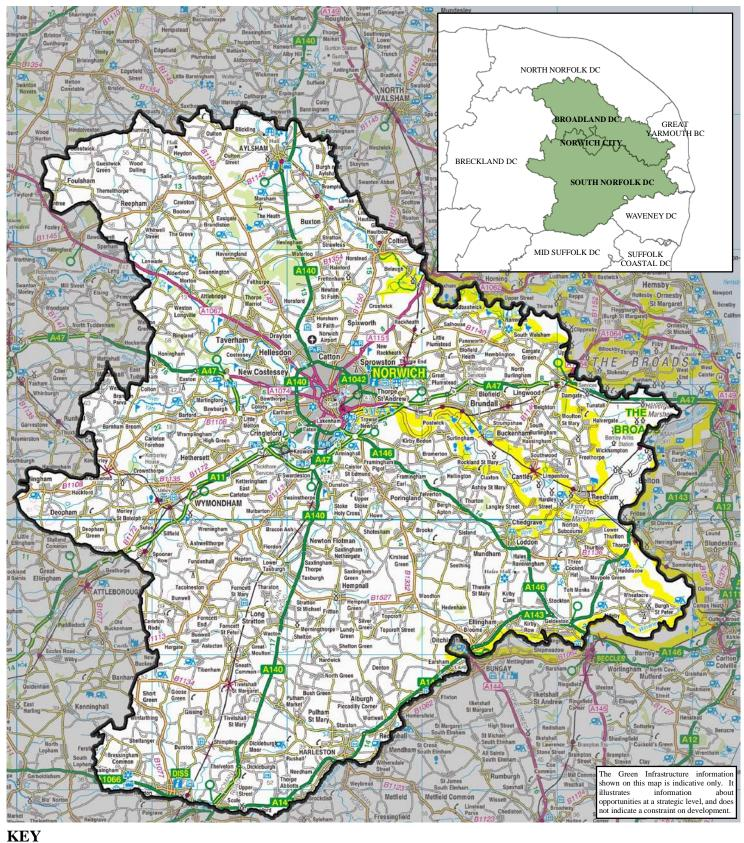
Green Infrastructure Policy Context Environmental Character and Local Distinctiveness Biodiversity and the Natural Environment Greenspaces and Access Networks

APPENDIX 2 – SUPPORTING INFORMATION

Project Brief Record of Stakeholder Consultation Greenspace Planning Policy Checklist Greenspace Management Options

ANNEX A

EXISTING BASELINE FIGURES

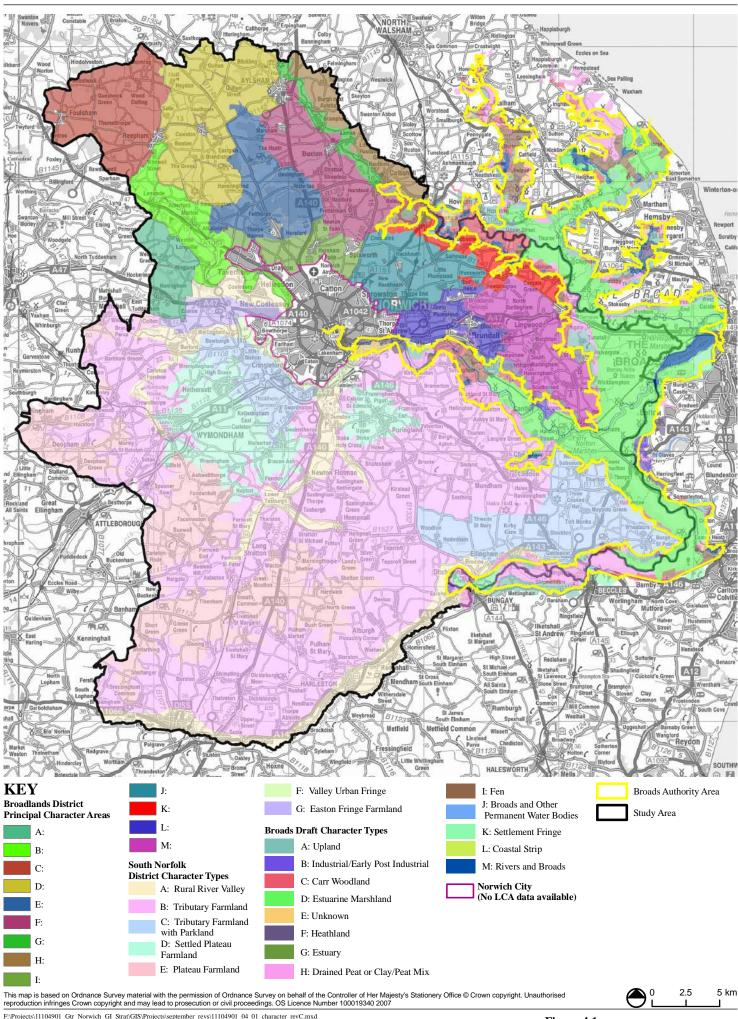


Broads Authority Area

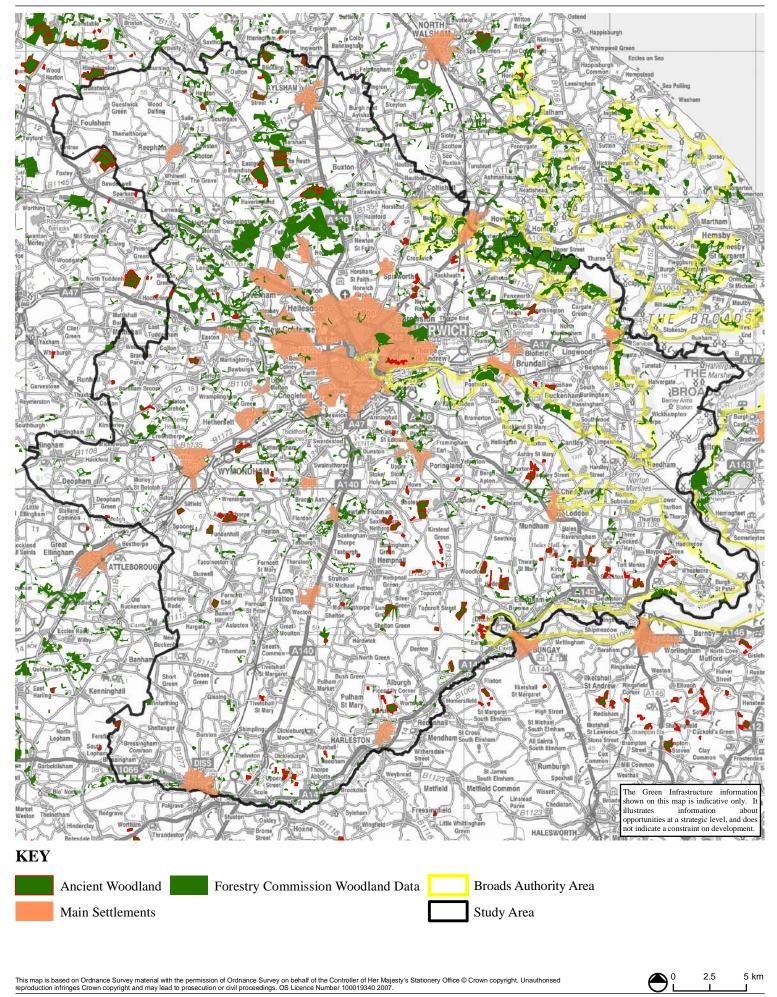
The Strategy Area

This map is based on Ordnance Survey material with the permission of Ordnance Survey on behalf of the Controller of Her Majesty's Stationery Office © Crown copyright. Unauthorised reproduction infringes Crown copyright and may lead to prosecution or civil proceedings. OS Licence Number 100019340 2007

F:\Projects\11104901_Gtr_Norwich_GI_Strat\GIS\Projects\september_revs\11104901_01_01_sa_revC.mxd CHRIS BLANDFORD ASSOCIATES www.cba.uk.net

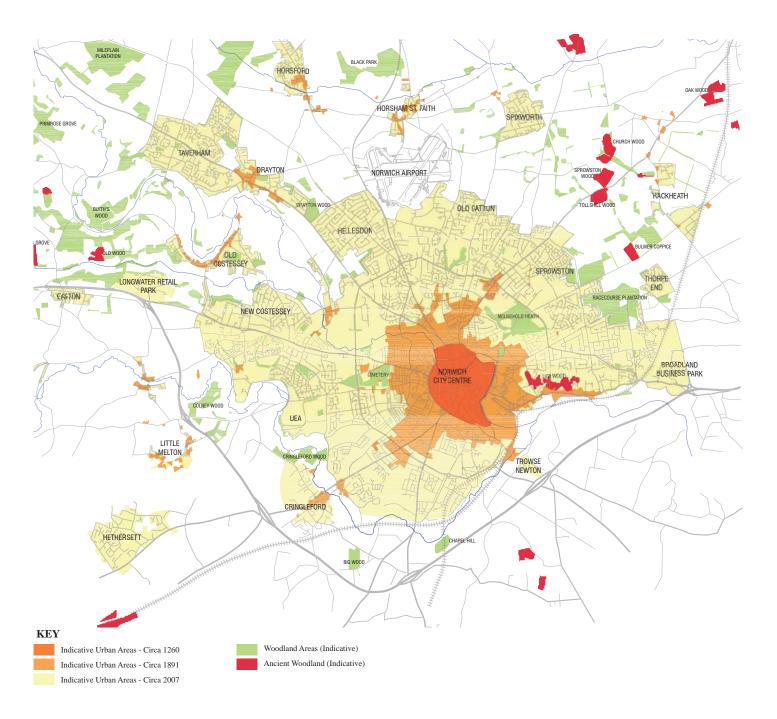


CHRIS BLANDFORD ASSOCIATES
www.cba.uk.net



GREATER NORWICH

Figure 4.2 GREEN INFRASTRUCTURE STRATEGY
Settlement Pattern and Woodland



The Green Infrastructure information shown on this map is indicative only. It illustrates information about opportunities at a strategic level, and does not indicate a constraint on development.

